

ROCKWALL CITY COUNCIL REGULAR MEETING Monday, May 01, 2023 - 5:00 PM City Hall Council Chambers - 385 Goliad St., Rockwall, TX 75087

I. Call Public Meeting to Order

II. Executive Session.

The City of Rockwall City Council will Recess into Executive Session to discuss the following matter as authorized by Chapter 551 of the Texas Government Code:

- Discussion regarding possible sale/purchase/lease of real property in the vicinity of the downtown area, pursuant to Section §551.072 (Real Property) and Section §551.071 (Consultation with Attorney)
- Discussion regarding process associated with filling upcoming vacancy for City Council Member -Place 4, pursuant to Section 551.074 (Personnel Matters) and Section §551.071 (Consultation with Attorney)
- **3.** Discussion regarding status of *North TX Municipal Water District (NTMWD) v. City of Heath* lawsuit, pursuant to Section 551.071 (Consultation with Attorney)

III. Adjourn Executive Session

IV. Reconvene Public Meeting (6:00 P.M.)

V. Invocation and Pledge of Allegiance - Councilmember Moeller

VI. Proclamations / Awards / Recognitions

- 1. Lemonade Day Proclamation Rockwall Area Chamber of Commerce
- 2. Professional Municipal Clerks Week Proclamation
- 3. National Day of Prayer Proclamation
- 4. Mental Health Awareness Month Proclamation
- 5. Rockwall County's Sesquicentennial Recognition Day Proclamation
- 6. Recognition of outgoing city councilmembers Bennie Daniels (Place 1) and Kevin Fowler (Mayor)

VII. Open Forum

This is a time for anyone to address the Council and public on any topic not already listed on the agenda or set for a public hearing. Per Council policy, public comments should be limited to three minutes out of respect for other citizens' time. If you have a topic that warrants longer time, please contact the City Secretary at kteague@rockwall.com to be placed on the Agenda during the "Appointment Items" portion of the meeting. This will allow your topic to be provided sufficient time for discussion and will permit proper notice to be given to the public. On topics raised during Open Forum, please know Council is not permitted to respond to your comments during the meeting since the topic has not been specifically listed on the agenda (the Texas Open Meetings Act requires that topics of discussion/deliberation be posted on an agenda not less than 72 hours in advance of the Council meeting). This, in part, is so that other citizens who may have the same concern may also be involved in the discussion.

VIII. Take any Action as a Result of Executive Session

IX. Consent Agenda

These agenda items are routine/administrative in nature, have previously been discussed at a prior City Council meeting, and/or they do not warrant Council deliberation. If you would like to discuss one of these items, please let the City Secretary know before the meeting starts so that you may speak during "Open Forum."

- **1.** Consider approval of the minutes from the April 17, 2023 regular city council meeting, and take any action necessary.
- Z2023-014 Consider a request by Julius Waffer for the approval of an ordinance for a <u>Specific Use</u> <u>Permit (SUP)</u> for <u>Residential Infill in an Established Subdivision</u> on a 1.0620-acre parcel of land identified as Lot 22 of the Canup Addition, City of Rockwall, Rockwall County, Texas, zoned Single-Family 7 (SF-7) District, situated within the Southside Residential Neighborhood Overlay (SRO) District, addressed as 512 Dickey Street, and take any action necessary (2nd Reading).
- 3. Z2023-015 Consider a request by Martha Balleza and Ana Quezada for the approval of an ordinance for a *Specific Use Permit (SUP)* for *Residential Infill in an Established Subdivision* on a 0.1650-acre parcel of land identified as Lot 1290 of the Lake Rockwall Estates #2 Addition, City of Rockwall, Rockwall County, Texas, zoned Planned Development District 75 (PD-75) for Single-Family 7 (SF-7) District, addressed as 223 Russell Drive, and take any action necessary (2nd Reading).
- 4. Z2023-017 Consider a request by Javier Silva on behalf of Nixon Estate and Judy Wible the approval of an ordinance for a <u>Specific Use Permit (SUP</u>) for Residential Infill in an Established Subdivision on a 0.16-acre parcel of land identified as Lot 11, Block C, Foree Addition, City of Rockwall, Rockwall County, Texas, zoned Single-Family 7 (SF-7) District, addressed as 711 Parks Avenue, and take any action necessary (2nd Reading).
- 5. Z2023-019 Consider the approval of an ordinance for a <u>Text Amendment</u> to Article 04, Permissible Uses, and Article 13, Definitions, of the Unified Development Code (UDC) to create a Credit Access Business land use, and take any action necessary (2nd Reading).
- **Z2023-020** Consider the approval of an ordinance for an <u>Amendment</u> to the Comprehensive Plan for the purpose of adopting changes to the Master Thoroughfare Plan contained in Appendix 'C', *Maps*, and take any action necessary (2nd Reading).
- 7. P2023-008 Consider a request by Daniel Boswell of RIV Properties on behalf of Brad Boswell of RIV Properties for the approval of a <u>Conveyance Plat</u> for Lots 1 & 2, Block A, George Morton Estates Addition being a 3.59-acre tract of land identified as Lots 1 & 2, Block 1; Lots 1, 2, 3, & 4, Block 2; Lots 1, 2, 3, & 4, Block 3; Lots 1, 2, 3, & 4, Block 5; Lots 1 & 2 and a portion of Lots 3 & 4, Block 6; Lots 2, 3, & 4, Block 7; Lots 1 & 2, Block 8; and Lots 1, 2, 3, & 4, Block 9, Moton Addition, City of Rockwall, Rockwall County, Texas, situated within the Hillside Mixed Use Subdistrict and the Horizon/Summer Lee Subdistrict of Planned Development District 32 (PD-32), generally located at the southwest corner of the intersection of Horizon Road and Summer Lee Drive, and take any action necessary.
- 8. P2023-009 Consider a request by Bob Pruett of Urban Structure on behalf of Garrett Poindexter of Cambridge Properties, LLC for the approval of a *Einal Plat* for Lots 1 & 2, Block A, Cambridge Estates Addition being a 6.247-acre tract of land identified as Tract 3 of the J. M. Allen Survey, Abstract No. 2, City of Rockwall, Rockwall County, Texas, zoned Planned Development District 10 (PD-10) for Commercial (C) District land uses, situated within the SH-205 By-Pass Overlay (SH-205 BY-OV) District and the SH-276 Overlay (SH-276 OV) District, situated at the southeast corner of the intersection of John King Boulevard and Discovery Boulevard, and take any action necessary.

X. Appointment Items

1. Appointment with representatives of the City of Rockwall Youth Advisory Council (YAC) to hear year-end program report and recognize graduating high schools seniors.

XI. Action Items

If your comments are regarding an agenda item below, you are usually asked by the Mayor to come forth to speak during Open Forum (near the start of the public meeting agenda (see above)). During Open Forum, please wait until the Mayor or Mayor Pro Tem calls you forth to the podium to speak (please limit to 3 minutes or less). Also, please turn in a (yellow) 'Request to Address City Council' form to the City Secretary either before the meeting or as you approach the podium.

1. Discuss and consider (re)appointments to the city's Historic Preservation Advisory Board and the Main Street Advisory Board, and take any action necessary.

XII. City Manager's Report, Departmental Reports and related discussions pertaining to current city activities, upcoming meetings, future legislative activities, and other related matters.

- **1.** Building Inspections Department Monthly Report March 2023
- 2. Fire Department Monthly Report March 2023
- 3. Police Department Monthly Report March 2023
- 4. Parks & Recreation Monthly Report March 2023
- 5. Sales Tax Historical Comparison
- 6. Water Consumption Historical Statistics

XIII. Executive Session.

The City of Rockwall City Council will Recess into Executive Session to discuss the following matter as authorized by Chapter 551 of the Texas Government Code:

XIV. Reconvene Public Meeting & Take Any Action as Result of Executive Session

XV. Adjournment

This facility is wheelchair accessible and accessible parking spaces are available. Request for accommodations or interpretive services must be made 48 hours prior to this meeting. Please contact the City Secretary's Office at (972) 771-7700 or FAX (972) 771-7727 for further information.

The City of Rockwall City Council reserves the right to adjourn into executive session at any time to discuss any of the matters listed on the agenda above, as authorized by Texas Government Code ¶ 551.071 (Consultation with Attorney) ¶ 551.072 (Deliberations about Real Property) ¶ 551.074 (Personnel Matters) and ¶ 551.087 (Economic Development)

I, Kristy Teague, City Secretary for the City of Rockwall, Texas, do hereby certify that this Agenda was posted at City Hall, in a place readily accessible to the general public at all times, on the 28th day of April, 2023 at 4PM and remained so posted for at least 72 continuous hours preceding the scheduled time of said meeting.

Kristy Teague, City Secretary or Margaret Delaney, Asst. to the City Sect. Date Removed



Muereas, Lemonade Day is a free, community-wide, educational initiative designed to teach children how to own and operate their own business; and

Miereas, this fun event introduces youth to foundational lessons by providing participants with the real world experience of starting and running a lemonade stand, the quintessential first business experience for many entrepreneurial youth in America; and

Miereas, program participants are encouraged to focus on four things -(1) set a goal; (2) make a plan; (3) work the plan; and (4) achieve their dreams; and

Whereas, the curriculum, activities, services, products and resources associated with Lemonade Day are made possible through generous donations from individuals, corporations, community organizations and foundations; and

Whereas, the Rockwall Area Chamber of Commerce's first ever Lemonade Day will be held Saturday, May 6 from 8 AM until 12 Noon.

Now, Therefore, I, Kevin Fowler, Mayor of the City of Rockwall, do hereby proclaim MAY 6, 2023, as



in the City of Rockwall, encouraging all local area residents and businesses to support these young entrepreneurs as they work diligently to create and run the very best lemonade stands and to thank all those who have worked to plan, execute, and participate in this most worthwhile learning experience.

In Witness Mhereof, I hereunto affix my hand and official seal this 1st day of May, 2023.

Kevin Fowler, Mayor



Proclamation

Whereas, the Office of "Municipal Clerk" is a time-honored, vital part of local government that exists throughout the world and is the oldest known public servant position; and

Whereas, the Municipal Clerk, also known as the "City Secretary," provides a professional link between citizens, elected officials, and professional staff throughout all areas of the local government organization; and

Whereas, the City Secretary is ever mindful of her neutrality and impartiality, pledging to render equal and professional services to all persons, both inside and outside of the organization; and

Whereas, some of the services the Rockwall's City Secretary Office provides include managing public information requests; preparing agendas and minutes for Council meetings; serving as the official record keeper and records manager for the City; preparing honorary recognitions in partnership with the Mayor, Council and other city departments; managing municipal elections; leading an internal team of employees to promote a positive culture within the organization; and working with Council to administer the Rockwall Youth Advisory Council program; and

Whereas, the Rockwall City Secretary's Office continually focuses on professionalism and knowledge, regularly participating in educational programs, seminars, and workshops, with Rockwall's City Secretary having attained and maintained a "Texas Registered Municipal Clerk" professional certification.

Now, Therefore, I, Kevin Fowler, Mayor of the City of Rockwall, Texas, do hereby proclaim the week of **APRIL 30 - MAY 6, 2023** as

PROFESSIONAL MUNICIPAL CLERKS WEEK

in the City of Rockwall and urge all citizens to become informed of the various responsibilities of the Rockwall City Secretary's office and to honor those staff members for the key role they play in the overall success of this organization.

In Witness Whereof, I hereunto set my hand and official seal on this 1st day of May, 2023.

Kevin Fowler, Mayor



Mereas, the first Continental Congress called for a national day of prayer in 1775, as did Abraham Lincoln in 1863; and

Mereas, Congress formally established the National Day of Prayer as an annual event in 1952 by a joint resolution signed by President Truman; and

Micreas, the law was amended and signed by President Reagan in 1988, officially designating the first Thursday in May for its observance; and

Micreas, this year's theme, "Pray Fervently in Righteousness and Avail Much," is based on the verse in James 5:16b, which tells us, "the effective, fervent prayer of a righteous man avails much;" and

Micreas, on Thursday, May 4th from 8:00 - 9:30 a.m., mayors from cities throughout Rockwall County will convene for the the annual Mayors' Prayer Breakfast at The Center near downtown Rockwall.

Now, Therefore I, Kevin Fowler, Mayor of the City of Rockwall, do hereby proclaim May 4, 2023, as:

NATIONAL DAY OF PRAYER

in the City of Rockwall, and invite all citizens to join me on May 4th and every day to pray for our nation, our state and our city.

In Mitness Miereof, I hereunto set my hand and official seal this Ist day of May 2023.

Revin Fowler, Mayor



Whereas, each year millions of Americans face the reality of living with mental illness, with almost everyone having been touched by it - either directly or through someone they care about - regardless of geography, gender, age, politics, or socio-economic status; and

Whereas, navigating life with a mental health condition can be tough, with stigma, bullying and discrimination often posing large obstacles to early identification and effective treatment that could potentially allow impacted individuals an ability to lead fuller, more productive lives; and

Mhereas, in the last year, the Rockwall Police Department has seen a 21 percent increase in calls for service in which mental health-related issues were involved; and

Whereas, the need for comprehensive, coordinated mental health services for children, youth, young adults, and families in our community is a critical responsibility; and

Othereas, we as a city vow to come together to help end the silence and stigma surrounding mental illness, which for far too long has made people feel isolated and alone and caused them to not seek the help they truly need.

Now, Therefore, I, Kevin Fowler, Mayor of the City of Rockwall, Texas, do hereby proclaim May 2023 as

MENTAL HEALTH AWARENESS MONTH

in the City of Rockwall and urge all citizens to help support mental health awareness and to display compassion and understanding to those who are navigating these types of challenges in their own, personal lives.

In Mitness Miereof, I hereunto set my hand and official seal this 1st day of May, 2023.

Kevin Fowler, Mayor



Whereas, Rockwall County celebrated its 150th anniversary on March 1, 2023; and

Whereas, Rockwall County was formed out of Kaufman County, as the then county seat was too inconvenient for citizens to travel to during those times; and

Whereas, Rockwall County covers 147 square miles, giving it the distinction of the smallest county in Texas and ranking it 40th in population out of 254 counties in the state; and

Whereas, the county formed with just under 3,000 population and is currently the 6th fastest growing county in the nation, with a population of approximately 116,000 people; and

Whereas, the county's first election was held in 1874 for 5 county officials, with Rockwall County now having 23 elected officials and 360 employees; and

Whereas, Rockwall County has always strived to provide a high quality of life to its citizenry; and

Whereas, it is fitting that the City of Rockwall join in the expression of pride and gratitude for the many benefits the Rockwall County community has enjoyed over the past 150 years due to its growth and prosperity.

Now, Therefore, I, Kevin Fowler, Mayor of the City of Rockwall, do hereby celebrate Rockwall County on this 150th year anniversary, declaring MAY 1, 2023, as

ROCKWALL COUNTY'S SESQUICENTENNIAL RECOGNITION DAY

in the City of Rockwall, encouraging all citizens to join together to congratulate Rockwall County on this most noteworthy milestone and to honor the individuals that have shaped the county's history, growth and development over the last 150 years.

In Witness Mhereof, I hereunto affix my hand and official seal this 1st day of May, 2023.

Kevin Fowler, Mayor



Proclamation

Whereas, Bennie Daniels and his wife of nearly 61 years, Gloria, are beloved, fortyseven year residents of Rockwall, with Bennie having enjoyed a 22-year long career as the owner of the first local State Farm insurance agency in town; and

Whereas, Bennie Daniels was elected to Place 3 on the Rockwall City Council in May of 2011, a position he held until 2015; and

Whereas, Bennie then returned to the City Council in Place 1 in May of 2017 and has now met the maximum terms of service after an additional six years on Council; and

Whereas, during the last six years, Bennie has passionately championed several efforts, including but not limited to, the following:

- Ongoing, devoted service as a Rockwall Police "Citizens on Patrol" volunteer;
- Spearheading and advocating efforts for the office space expansion of the Police Department's Community Services Division, funding a new location at the Rockwall Technology Park, which provided a much-needed operational base South of IH-30, especially considering the upcoming, 5-year IH-30 reconstruction project;
- Partnering with residents David Cutcomb and John Adams to initiate and help bring to fruition the 190' tall pole displaying a 50'x80' American flag on IH-30, establishing a grand, patriotic entryway feature for citizens and visitors to enjoy for years to come;
- Consistently supporting the Council's lowering of the tax rate from 50.31 cents in fiscal year 2012 down to 29.25 cents in the most recent fiscal year;
- Providing unwavering support to our public safety departments, always supporting additional fire and police personnel and associated, vital equipment.

Now. Therefore, I, Kevin Fowler, Mayor of the City of Rockwall, Texas, do hereby

proclaim May 1, 2023 as

BENNIE DANIELS APPRECIATION DAY

in the City of Rockwall and urge all citizens to recognize and applaud Councilmember Daniels for his vision, leadership and many dedicated years of service to our great city.

In Witness Whereof, I hereunto set my hand and official seal this 1st day of May, 2023.

Kevin Fowler, Mayor



Othereas. Kevin Fowler was elected to the Rockwall City Council, Place 3 in May of 2015, thereafter serving as Mayor Pro Tem and becoming Mayor in May of 2021; and

Okcreas, now having served the maximum allowable years of service, it is fitting to recognize the mayor for his many contributions to our great city; and

Othereas, with a commitment to Rockwall's strong history, Kevin led efforts for Council's funding and completion of the Discovery Statue, a project originally envisioned in 2004; and

Othereas, with a commitment to the city's Art in Public Places, Kevin supported Council's efforts to bring to fruition the citywide Guitar Project and Butterfly Project; and

Othereas, with a commitment to the taxpayers, Kevin consistently supported lowering the city tax rate, reducing it from 49.55 cents in 2015 down to 29.25 cents in this fiscal year; and

Othereas, with a commitment to patriotism, Kevin provided support for the city's American Flag project on IH-30, nationally showcasing it on Fox News upon its completion; and

Officeas, with a commitment to planning for future growth, Kevin served on the Countywide Road Consortium, with its most recent project being the IH-30 expansion - the largest public infrastructure investment in the history of Rockwall County; and

Othereas, with a commitment to public safety, Kevin supported adding 16 police officers and 28 firefighters during his tenure, which more than doubled Fire Department staffing; and

Okcreas, over the years, Kevin has had a history of servitude, volunteering his time to benefit numerous noteworthy boards, commissions, committees and organizations.

Now, Therefore, I, Trace Johannesen, Mayor Pro Tem of the City of Rockwall, Texas, do hereby proclaim May 1, 2023 as

MAYOR KEVIN FOWLER APPRECIATION DAY

in the City of Rockwall and encourage all citizens to applaud Mayor Fowler for his years of service on the Rockwall City Council and to wish him the very best in his future endeavors.

In Witness Whereof, I hereunto set my hand and official seal this the 1st day of May, 2023.

Trace Johannesen, Mayor Pro Tem



ROCKWALL CITY COUNCIL REGULAR MEETING Monday, April 17, 2023 - 5:00 PM City Hall Council Chambers - 385 Goliad St., Rockwall, TX 75087

I. CALL PUBLIC MEETING TO ORDER

Mayor Fowler called the public meeting to order at 5:00 p.m. Present were Mayor Kevin Fowler, Mayor Pro Tem Trace Johannesen, and Councilmembers Dennis Lewis, Clarence Jorif, Anna Campbell, and Bennie Daniels. Assistant City Manager Joey Boyd was also present, and City Attorney Frank Garza was present for Executive Session via video teleconference (ZOOM). City Councilmember Mark Moeller and City Manager Mary Smith were absent from the meeting.

Mayor Fowler read the below-listed discussion items into the record before recessing the public meeting to go into Executive Session.

II. EXECUTIVE SESSION.

THE CITY OF ROCKWALL CITY COUNCIL WILL RECESS INTO EXECUTIVE SESSION TO DISCUSS THE FOLLOWING MATTER AS AUTHORIZED BY CHAPTER 551 OF THE TEXAS GOVERNMENT CODE:

- 1. Discussion regarding (re)appointments to city regulatory boards, commissions, and committees specifically the N. TX Municipal Water District (NTMWD) pursuant to Section 551.074 (Personnel Matters)
- Discussion regarding process associated with filling upcoming vacancy for City Council Member Place 4, pursuant to Section 551.074 (Personnel Matters) and Section §551.071 (Consultation with Attorney) Discussion regarding status of North TX Municipal Water District (NTMWD) v. City of Heath lawsuit ,
- 3. pursuant to Section 551.071 (Consultation with Attorney)
- **4.** Discuss and consider the approval of an **ordinance** amending Article IV, *Noise*, of Chapter 16, *Environment*, of the Municipal Code of Ordinances for the purpose of extending the applicability of this section, and take any action necessary. (1st Reading)
 - **III. ADJOURN EXECUTIVE SESSION**

Council adjourned Ex. Session at 5:57 p.m.

IV. RECONVENE PUBLIC MEETING (6:00 P.M.)

Mayor Fowler reconvened the public meeting at 6:00 p.m.

V. INVOCATION AND PLEDGE OF ALLEGIANCE - COUNCILMEMBER DANIELS

Councilmember Daniels delivered the invocation and led the Pledge of Allegiance.

VI. PROCLAMATIONS / AWARDS / RECOGNITIONS

- 1. "Happy 103rd, Harvey!" Day Proclamation
- 2. Citizen Lifesaving Award Gustavo Rubio Rockwall Fire Department Explorer
- Outstanding Unit Citation Rockwall Fire Department, Engine 2 Shift A & Rockwall County EMS Firefighter Michael Sauder
 Firefighter Julio Peralta
 Firefighter Bogdan Rusmanica

Harvey Ladd came forth and was recognized for his 103rd birthday by Mayor Fowler and representatives from Representative Justin Holland's and Senator Bob Hall's office.

Regarding items #2 and #3 above, Fire Chief Kenneth Cullins came forth, along with representatives from Rockwall County EMS/Medic Rescue to recognize each of these individuals for saving lives. Gustavo Rubio, a high school student currently participating in the Rockwall Fire Department's "Explorers Program" was recognized for performing the Heimlich maneuver on a fellow student at his high school – North Forney High – and saving the student's life.

Regarding Firefighters Sauder, Peralta and Rusmanica, Chief Cullins read and presented an Outstanding Unit Citation, for this crew helping save the life of a patient who had been choking and was unresponsive when they arrived, yet ended up making a full recovery thereafter.

Regarding this same choking incident, Russ Warren, Chief of Operations with Rockwall County EMS, then read and presented awards to two paramedics – Riley Watson and Seth Bogard - who worked on the same patient, also helping to save the choking patient's life.

VII. OPEN FORUM

Mayor Fowler explained how Open Forum is conducted, asking if anyone would like to come forth and speak at this time.

Scott Mullen 1190 Crestcove Drive Rockwall, TX

Mr. Mullen shared that he is one of the business owners of "The Northside (Bar & Grill)," which he generally indicated is an outdoor, family friendly entertainment venue (located just outside of Rockwall's north city limits). His business caters to people ranging in age from 25 to 55 years old and their families. Mr. Mullen shared that his business has been more popular than expected. He is privy to comments made at a city council meeting a couple of meetings ago. He is here to set the record straight. He indicated his venue is not open until 2AM. He has cameras on site that will indicate otherwise. Furthermore, he has been on site since March 4, and only one person has reached out to him to ask about the noise. And, when that person did reach out, the music was turned down. It stays open until 9PM on weekdays and closes at 11PM on Fridays and Saturdays. Live music is played from 6-9PM on Fridays and from 5-8PM on Saturdays and from 2-5PM on Sundays. On Tuesdays, there is karaoke, and on Thursdays there are family friendly movies shown. He explained that he would like the opportunity to continue operating his business in a respectful manner here in Rockwall County.

Don Mullen 814 Petterson Street Royse City, TX

Mr. Mullen shared that he is the father of Scott Mullen (mentioned above). He fears that information previously provided to the city council at a prior council meeting was not accurate. Mr. Mullen shared that his venue has never been open until 2AM. He does not agree that they are open that late and that there is loud music and nuisances occurring. He shared that about 95% of the feedback he has heard regarding the venue has been very positive. He is not aware of a lot of complaints that have been brought to his or his son's attention. He believes his son's venue provides a much-needed entertainment venue to the north side of the community. He encouraged city leadership to come out to see and visit the venue

in person before making any ordinance-related changes that would restrict noise. He generally shared that he would like to work with everyone to make everyone happy.

Keith Austin 3918 Gatewick (in the Castle Ridge Estates subdivision)

Mr. Austin came forth and shared that he lives in a home that directly abuts The Northside venue, and he and his wife hear no nuisance-related noise when sitting out on their back patio at night.

Jana Durfee 828 Cedarbluff Drive Rockwall, TX 75087

Mrs. Durfree came forth and shared that her home also abuts The Northside, and she never hears the music while inside of her home. Also, on occasion, she can hear the noise while outside in her backyard, but it is no louder than what she would hear if a neighbor or herself were playing music while outdoors.

Jennifer Dayman 519 Cellars Court Rockwall, TX (the Harland Park subdivision)

Mrs. Dayman came forth and shared that she is glad to know that some of her neighbors are not having the issues that she and her family are experiencing related to loud music and noise coming from The Northside venue. However, where she personally lives, the noise is loud, and it happens even on weeknights. For example, she had to call the Sheriff's office because at 9:57 PM on a Tuesday night the noise was occurring, and it went on until about 10:45 p.m. that night. She went on to express that when she calls the venue, no one answers, and there is no ability to leave a message. So she remains frustrated, recognizing it may not be the best time to have dialogue (when she's frustrated). She invited Council Members to come visit her back yard and/or her home to listen to and experience the loud noise and music she is having to deal with on a regular, recurring basis at her home. She generally encouraged the Council to pass a noise-related ordinance that would help rectify the situation.

Dennis Dayman 519 Cellars Court Rockwall, TX

Mr. Dayman came forth and shared sentiments that the owners of The Northside venue are not "neighbor friendly." He expressed the belief that the Northside Bar and Grill does not care about the neighbors or their concerns. He strongly encouraged the City to evaluate how to rectify – not only the loud music and noise – but also patrons parking in areas where they should not be parking and trespassing on private property. He generally expressed strong concern about public nuisance-related activities taking place in and around the Northside Bar and Grill venue.

Yvonne Sullivan 521 Cellars Court Rockwall, TX

Mrs. Sullivan shared that she agrees with what The Dayman's have come forth and shared. She personally has a frustration level that is quite high, and she is at a loss to know what to do. Mrs. Sullivan shared that

she welcomes 'common sense.' She believes this is a matter of – "not what we CAN do" – but, rather "what we should do." Mrs. Sullivan shared that windows in her living room bang and clatter due to the loud music.

Sulaine Callaway 517 Cellars Court Rockwall, TX

Mrs. Callaway shared that she and some of her neighbors met with the owners of The Northside venue prior to it being established, and residents were assured that the things that are now occurring would in fact not occur. However, unfortunately, that is not true. She generally went on to describe the nature of the loud music that only seems to get worse and worse and louder and louder. Also, the music is not just on the weekends – it occurs on weekdays as well. She will appreciate any help that the City can possibly provide regarding these concerns.

Tisa White 3718 Huntcliff Drive Rockwall, TX 75087

Mrs. White shared that she lives near The Northside venue. She asked 'if there are no problems occurring, then what is the problem with the city passing a noise-related ordinance?' Mrs. White shared that she and her family moved here in 1990. A few years ago, she and her husband bought their dream home in Castle Ridge, and they absolutely love their home. She speaks to folks about 'death and dying' a lot in her course of work. So, coming home is a reprieve, and – although she wants her home to be her 'sanctuary' – it is not able to be so due to the loud, awful noise / music. She begged the Council to do what they can to make the noise stop.

Jennifer Ziesk 7120 Hunt Lane Rockwall, TX 75087

Mrs. Ziesk shared that she has been a resident at this address since 2013. She lives 2.9 miles from the venue, and – from her back yard – she can hear the entire musical playlist from The Northside venue. It is not fun to hear from her home. It is a complete nuisance. She invited Council to come visit her back yard and hear and observe what she hears and is experiencing. She believes that the loud music noise needs to be scaled back. She went on to read brief letters of concern from Robert and Connie Brennan at 505 Bessie Street and Gilbert and Georgia Pier at 7133 Hunt Lane. They are two neighbors who live even further away from the outdoor music venue than she does, and they too hear awfully loud music and noises from their homes. She generally expressed support for rectifying the noise and nuisances.

Chase Myrick 2224 Barlass Drive Rockwall, TX 75087

Mr. Myrick came forth, indicating he is one of the owners of The Northside Bar & Grill. He shared that he is happy to adjust the sound volumes and redirect the speakers so as to help be respectful of neighbors.

There being no one else wishing to come forth and speak at this time, Mayor Fowler then closed Open Forum.

VIII. TAKE ANY ACTION AS A RESULT OF EXECUTIVE SESSION

Mayor Pro Tem Johannesen moved to reappoint Chip Imrie to serve an additional, two-year term on the North Texas Municipal Water District Board of Directors (from June 1 2023 – May 31, 2025). Councilmember Jorif seconded the motion, which passed by a vote of 6 ayes with 1 absence (Moeller).

IX. CONSENT AGENDA

- **1.** Consider approval of the minutes from the April 3, 2023 regular city council meeting, and take any action necessary.
- 2. Consider approval of an ordinance amending Chapter 10. Building and Building Regulations, Articles III, IV, V, VI, VII, VII, IX, X, and XI of the Municipal Code of Ordinances and adopting a new Article XVII, for the purpose of adopting the 2021 International Building, Residential, Mechanical, Plumbing, Fuel Gas, Energy Conservation, Electrical, Building, and Swimming Pool and Spa Codes, including reflecting local amendments, exceptions and related changes, and take any action necessary. (2nd reading)
- 3. Consider an ordinance repealing Article II. Fire Code Standards, Secs. 18-32 and 18-33 of Chapter 18. Fire Prevention and Protection of the Rockwall Municipal Code of Ordinances and adopting new Secs. 18-32 and 18-33 for the purpose of adopting the 2021 International Fire Code including certain Appendices (B, D, H, L and N) and reflecting local amendments, exceptions, and related changes while retaining Subsection (41) (2006 IFC, Section 903.2, as adopted by Ord. 11-24), and take any action necessary. (2nd reading)
- 4. Consider an ordinance amending Section 26-505, *Prohibited in Specific Places*, of Article VII, *Stopping, Standing, or Parking*, of Chapter 26, *Motor Vehicles & Traffic*, of the Municipal Code of Ordinances to include the prohibition of parking on N. Goliad Street from FM-552 to John King Boulevard and on Shenandoah Lane from All Angels Hill Lane to the eastern terminus of Shenandoah Lane, and take any action necessary. (2nd reading)
- 5. P2023-006 Consider a request by Matthew Devermond on behalf of Donald Wallace for the approval of a <u>Final</u> <u>Plat</u> for Lots 1-3, Block A, Wallace Addition being a 8.17-acre tract of land being identified as all of Tracts 45-02 & 45-07 and a portion of Tract 44-01 of the W. W. Ford Survey, Abstract No. 80 of Rockwall, Rockwall County, Texas, zoned Single-Family Estate 1.5 (SFE-1.5) District, generally located on the northside of Wallace Lane, and take any action necessary.
- 6. P2023-007 Consider a request by Ryan Joyce on Michael Joyce Properties on behalf of Bret Pedigo of TM Terraces, LCC for the approval of a <u>Final Plat</u> for the Terraces Subdivision consisting of 181 single-family residential lots on a 94.144-acre tract of land being identified as a portion of Tract 4 & 4-01 of the M. B. Jones Survey, Abstract No. 122 and Tracts 13 & 25 and a portion of Tracts 25-1 & 26 of the W. M. Dalton Survey, Abstract No. 72, City of Rockwall, Rockwall County, Texas, zoned Agricultural (AG) District and Planned Development District 93 (PD-93) for Single-Family 10 (SF-10) District land uses, situated within the SH-66 Overlay (SH-66 OV) District, located south of the intersection of Cornelius Road and FM-1141, and take any action necessary.
- **7.** Consider approval of a resolution affirming application for a 2023 Texas Parks and Wildlife Boating Access Grant in the amount of \$1,250,000.00 for parking expansion at the SH-66 Boat Ramp with City matching funds in the amount of \$312,500.00 to be funded by 'reserves,' and take any action necessary.

Councilmember Lewis moved to approve the entire Consent Agenda (#s 1, 2, 3, 4, 5, 6 and 7). Councilmember Jorif seconded the motion. The ordinance captions were read as follows:

CITY OF ROCKWALL

ORDINANCE NO. 23-24

AN ORDINANCE OF THE CITY COUNCIL OF THE CITY OF ROCKWALL, TEXAS, AMENDING CHAPTER 10 BUILDINGS AND BUILDING REGULATIONS, ARTICLES III, IV, V, VI, VII, VII, IX AND X OF THE CODE OF ORDINANCES; REPEALING ARTICLES III, IV, V, VI, VII, VII, IX, AND X IN THEIR ENTIRETY; AMENDING ARTICLE XI, DIVISION 2, SECTION 10-425; ADOPTING A NEW ARTICLE XVII. "SWIMMING POOL AND SPA CODE;" PROVIDING FOR A PENALTY OF FINE NOT TO EXCEED THE SUM OF TWO THOUSAND DOLLARS (\$2,000.00) FOR EACH OFFENSE AND A SEPARATE OFFENSE SHALL BE DEEMED COMMITTED ON EACH DAY DURING OR ON WHICH A VIOLATION OCCURS; PROVIDING FOR A SEVERABILITY CLAUSE; PROVIDING FOR A REPEALER CLAUSE; PROVIDING FOR AN EFFECTIVE DATE.

CITY OF ROCKWALL, TEXAS ORDINANCE NO. <u>23-25</u>

AN ORDINANCE OF THE CITY COUNCIL OF THE CITY OF ROCKWALL, TEXAS, REPEALING ARTICLE II. FIRE CODE STANDARDS, SEC. 18-32 AND SEC. 18-33 OF CHAPTER 18 FIRE PREVENTION AND PROTECTION OF THE ROCKWALL MUNICIPAL CODE OF ORDINANCES AND ADOPTING A NEW SEC. 18-32 AND A NEW SEC. 18-33 OF SAID CHAPTER AND ARTICLE, INCLUDING SPECIFIED LOCAL AMENDMENTS TO THE 2021 INTERNATIONAL FIRE CODE, INCLUDING APPENDICIES B, D, H, L, AND N WITH THE EXCEPTION OF SUBSECTION (41) (2006 IFC, SECTION 903.2, AS ADOPTED BY ORD. 11-24); PROVIDING FOR A PENALTY OF FINE NOT TO EXCEED THE SUM OF TWO THOUSAND DOLLARS (\$2,000.00) FOR EACH OFFENSE AND A SEPARATE OFFENSE SHALL BE DEEMED COMMITTED ON EACH DAY DURING OR ON WHICH A VIOLATION OCCURS; PROVIDING FOR A SEVERABILITY CLAUSE; PROVIDING FOR A REPEALER CLAUSE; PROVIDING FOR AN EFFECTIVE DATE.

CITY OF ROCKWALL ORDINANCE NO. <u>23-26</u>

AN ORDINANCE OF THE CITY COUNCIL OF THE CITY OF ROCKWALL, TEXAS, AMENDING THE MUNICIPAL CODE ORDINANCES OF THE CITY OF ROCKWALL, BY AMENDING SECTION 26-505, *PROHIBITED IN SPECIFIC PLACES*, OF ARTICLE VII, *STOPPING, STANDING OR PARKING*, OF CHAPTER 26, *MOTOR VEHICLES AND TRAFFIC*, TO INCORPORATE ADDITIONAL STREETS SUBJECT TO THE PROHIBITED PARKING REQUIREMENTS; PROVIDING FOR A PENALTY OF FINE NOT TO EXCEED THE SUM OF TWO HUNDRED DOLLARS (\$200.00) FOR EACH OFFENSE; PROVIDING FOR A SEVERABILITY CLAUSE; PROVIDING FOR A REPEALER CLAUSE; PROVIDING FOR AN EFFECTIVE DATE.

The motion to approve the Consent Agenda items passed by a vote of 6 ayes with 1 absence (Moeller).

X. APPOINTMENT ITEMS

1. Appointment with Planning & Zoning Commission representative to discuss and answer any questions regarding planning-related cases on the agenda.

Sedric Thomas, Chairman of the city's Planning & Zoning Commission, came forth and briefed the Council on recommendations of the Commission regarding planning-related items on tonight's agenda. Council took no action at this time as a result of Mr. Thomas' briefing.

At this time, Mayor Fowler reordered the meeting agenda to address Action Item #1 next.

XI. PUBLIC HEARING ITEMS

Z2023-014 - Hold a public hearing to discuss and consider a request by Julius Waffer for the approval of an ordinance for a <u>Specific Use Permit (SUP)</u> for Residential Infill in an Established Subdivision on a 1.0620-acre parcel of land identified as Lot 22 of the Canup Addition, City of Rockwall, Rockwall County, Texas, zoned Single-Family 7 (SF-7) District, situated within the Southside Residential Neighborhood Overlay (SRO) District, addressed as 512 Dickey Street, and take any action necessary (1st Reading).

Planning Director, Ryan Miller, provided background information concerning this agenda item. This is a request that will allow the applicant to construct a single-family home within the existing Southside Neighborhood. The city's P&Z Commission voted 6 to 0 to recommend approval of this request. In addition, following zoning notification letters being sent out to adjacent property and land owners located within 500' of the subject property, staff did receive one notice and one email back in favor of the applicant's request.

Council is being asked to consider the proposed size, location and architecture of the proposed home when compared to the existing, nearby housing.

In this case, the applicant's proposed garage is oriented in front of the front façade of the proposed single-family home; however, staff should point out that this is not atypical for this subdivision or properties located within the Southside Neighborhood Residential Overlay (SRO) District. A waiver to the garage orientation is a discretionary decision for the City Council pending a recommendation from the Planning and Zoning Commission. If this Specific Use Permit (SUP) request is approved by the Planning and Zoning Commission and City Council, the garage setback requirement will be waived. With the exception of the garage orientation, the proposed single-family home meets all of the density and dimensional requirements as stipulated by the Unified Development Code (UDC) for a property in a Single-Family 7 (SF-7) District and the Southside Residential Neighborhood Overlay (SRO) District.

Mayor Fowler opened the public hearing, asking if anyone would like to come forth and speak at this time.

Mrs. Dina Salgado 510 Dickie Street Rockwall, TX

Mrs. Salgado came forth and expressed that she and her husband have concerns about where the driveway of this home may be placed / configured. Mr. Miller, Planning Director, invited Ms. Salgado to contact him, outside of the council meeting, to further discuss her concerns.

There being no one else wishing to come forth and speak, Mayor Fowler closed the Public Hearing.

Councilmember Daniels moved to approve Z2023-014. Councilmember Johannesen seconded the motion. The ordinance caption was read as follows:

CITY OF ROCKWALL ORDINANCE NO. <u>23-XX</u> SPECIFIC USE PERMIT NO. <u>S-2XX</u>

AN ORDINANCE OF THE CITY COUNCIL OF THE CITY OF ROCKWALL, TEXAS, AMENDING THE UNIFIED DEVELOPMENT CODE (UDC) [ORDINANCE NO. 20-02] OF THE CITY OF ROCKWALL, ROCKWALL COUNTY, TEXAS, AS PREVIOUSLY AMENDED, SO AS TO GRANT A SPECIFIC USE PERMIT (SUP) FOR *RESIDENTIAL INFILL IN AN ESTABLISHED SUBDIVISION* TO ALLOW THE CONSTRUCTION OF A SINGLE-FAMILY HOME ON A 1.0620-ACRE PARCEL OF LAND, IDENTIFIED AS LOT 22 OF THE CANUP ADDITION, CITY OF ROCKWALL, ROCKWALL COUNTY, TEXAS; AND MORE SPECIFICALLY DESCRIBED AND DEPICTED IN *EXHIBIT 'A'* OF THIS ORDINANCE; PROVIDING FOR SPECIAL CONDITIONS; PROVIDING FOR A PENALTY OF FINE NOT TO EXCEED THE SUM OF TWO THOUSAND DOLLARS (\$2,000.00) FOR EACH OFFENSE; PROVIDING FOR A SEVERABILITY CLAUSE; PROVIDING FOR A REPEALER CLAUSE; PROVIDING FOR AN EFFECTIVE DATE.

The motion passed by a vote of 6 ayes to 0 nays.

2. Z2023-015 - Hold a public hearing to discuss and consider a request by Martha Balleza and Ana Quezada for the approval of an ordinance for a <u>Specific Use Permit (SUP)</u> for Residential Infill in an Established Subdivision on a 0.1650-acre parcel of land identified as Lot 1290 of the Lake Rockwall Estates (LRE) #2 Addition, City of Rockwall, Rockwall County, Texas, zoned Planned Development District 75 (PD-75) for Single-Family 7 (SF-7) District, addressed as 223 Russell Drive, and take any action necessary (1st Reading).

Mr. Miller, Planning Director, provided background information concerning this agenda item. The applicant would like to construct a single-family home with in the LRE Subdivision. Council is being asked to consider the size, location and architecture of the proposed home when compared to the existing,

nearby housing. According to Section 04, Residential Parking, of Article 06, Parking and Loading, of the Unified Development Code (UDC), "(i)n single-family or duplex districts, parking garages must be located at least 20-feet behind the front façade for front entry garages …" In this case, the applicant's proposed garage is oriented in front of the front façade of the proposed single-family home by six (6) feet, three (3) inches. Staff pointed out that this is not atypical for this subdivision. A waiver to the garage orientation is a discretionary decision for the City Council pending a recommendation from the Planning and Zoning Commission. If approved as part of the Specific Use Permit (SUP) request, the City Council will be waiving the garage orientation -- the proposed single-family home meets all of the density and dimensional requirements stipulated by Planned Development District 75 (PD-75) [Ordinance No. 09-37] and the Unified Development Code (UDC).

Staff mailed 147 notices to property owners and occupants within 500-feet of the subject property. There are no Homeowner's Associations (HOAs) or Neighborhood Organizations within 1,500-feet of the subject property participating in the Neighborhood Notification Program. Staff received one (1) notification in favor of the request.

Mayor Fowler opened and then closed the public hearing, as no one wished to come forth and speak at this time. Councilmember Lewis then moved to approve Z2023-015. Councilmember Jorif seconded the motion. The ordinance caption was read as follows:

CITY OF ROCKWALL ORDINANCE NO. <u>23-XX</u> SPECIFIC USE PERMIT NO. <u>S-2XX</u>

AN ORDINANCE OF THE CITY COUNCIL OF THE CITY OF ROCKWALL, TEXAS, AMENDING PLANNED DEVELOPMENT DISTRICT 75 (PD-75) [ORDINANCE NO. 16-01] AND THE UNIFIED DEVELOPMENT CODE (UDC) [ORDINANCE NO. 20-02] OF THE CITY OF ROCKWALL, ROCKWALL COUNTY, TEXAS, AS PREVIOUSLY AMENDED, SO AS TO GRANT A SPECIFIC USE PERMIT (SUP) FOR *RESIDENTIAL INFILL IN AN ESTABLISHED SUBDIVISION* TO ALLOW THE CONSTRUCTION OF A SINGLE-FAMILY HOME ON A 0.1690-ACRE PARCEL OF LAND, IDENTIFIED AS LOT 1290 OF THE LAKE ROCKWALL ESTATES #2 ADDITION, CITY OF ROCKWALL, ROCKWALL COUNTY, TEXAS; AND MORE SPECIFICALLY DESCRIBED AND DEPICTED IN *EXHIBIT 'A'* OF THIS ORDINANCE; PROVIDING FOR SPECIAL CONDITIONS; PROVIDING FOR A PENALTY OF FINE NOT TO EXCEED THE SUM OF TWO THOUSAND DOLLARS (\$2,000.00) FOR EACH OFFENSE; PROVIDING FOR A SEVERABILITY CLAUSE; PROVIDING FOR A REPEALER CLAUSE; PROVIDING FOR AN EFFECTIVE DATE.

The motion passed by a vote of 6 ayes with 1 absence (Moeller).

3. Z2023-016 - Hold a public hearing to discuss and consider a request by Johnathan Martinez on behalf of Donna C. Pritchard for the approval of an ordinance for a <u>Specific Use Permit (SUP)</u> allowing a Bail Bond Service on a 0.423-acre parcel of land identified as Lot 1, Block 1, Garland Federal Savings & Loan Addition, City of Rockwall, Rockwall County, Texas, zoned Commercial (C) District, situated within the SH-205 Overlay (SH-205 OV) District, addressed as 1901 S. Goliad Street [SH-205], and take any action necessary (1st Reading).

Mr. Miller, Planning Director, provided background information concerning this agenda item. The applicant would like to open a bail bond service in this "commercial" shopping center location. According to the Rockwall Central Appraisal District (RCAD) there is an existing 2,984 SF shopping center situated on the subject property. In this case, the applicant is requesting to operate out of one (1) of the three (3) suites in the existing building. According to the applicant's letter, the applicant currently has four (4) employees that would work at this location. The business would operate seven (7) days a week from 8am-8pm, with the phone lines staying open 24-hours a day. There is another bail bond service business operating directly across from this property.

On March 21, 2023, staff mailed 34 notices to property owners and occupants within 500-feet of the subject property. Staff also notified the Waterstone Homeowner's Association (HOA), which is the only HOA/Neighborhood Organization within 1,500-feet of the subject property participating in the Neighborhood Notification Program. Four notices were received back in opposition, and one was received back in favor of the request. The city's P&Z Commission denied this request by a vote of 6 to 0. Because of the denial, any potential approval will require a $\frac{3}{4}$ super majority vote of Council (5 of the 6 council members in attendance) in order to be approved.

Jonathan Martinez 3237 Tower Trail Dallas, TX

Mr. Martinez indicated that this business exists at another location in Dallas County already, and there is also an office in Tarrant County. They get multiple calls for service out of Rockwall County. So that is why they are trying to do business here in Rockwall.

Nadia Godiness 10011 Pebble Valley Lane Dallas, TX 75217

Ms. Godiness shared that she is the office manager of the other locations, and they are covered by insurance as a "financial casualty insurance." Their company helps all kinds of people in need. They work closely with the sheriff offices too. She is disappointed that the P&Z denied this request. She generally appealed to the Council to approve this request, despite it having been denied by the P&Z.

Mayor Pro Tem Johannesen shared that the City's Planning & Zoning Commission voted this request down because it is not in conformance with the city's overall, comprehensive plan that has been created by citizens of the City. Therefore, there would have to be an overwhelmingly compelling reason to overturn the recommendation of the P&Z Commission. He indicated that he is not in favor of approving this request.

Councilmember Jorif moved to deny Z2023-016. Councilmember Daniels seconded the motion. The motion to deny the item passed by a vote of 6 ayes with 1 absence (Moeller).

4. Z2023-017 - Hold a public hearing to discuss and consider a request by Javier Silva on behalf of Nixon Estate and Judy Wible the approval of an ordinance for a <u>Specific Use Permit (SUP)</u> for Residential Infill in an Established Subdivision on a 0.16-acre parcel of land identified as Lot 11, Block C, Foree Addition, City of Rockwall, Rockwall County, Texas, zoned Single-Family 7 (SF-7) District, addressed as 711 Parks Avenue, and take any action necessary (1st Reading).

Mr. Miller, Planning Director, provided background information concerning this agenda item. The applicant would like to construct a single-family home near Parks Avenue and Heath Street. Council is being asked to consider the size, location and architecture of the proposed home when compared to the existing, nearby housing. In this case, the applicant's proposed garage is oriented in front of the front façade of the proposed single-family home. A waiver to the garage orientation is a discretionary decision for the City Council pending a recommendation from the Planning and Zoning Commission. If approved as part of the Specific Use Permit (SUP) request, the City Council will be waiving the garage orientation requirement. With this being said, staff pointed out that, with the exception of the garage orientation, the proposed single-family home meets all of the density and dimensional requirements for a property located in a Single-Family 7 (SF-7) District. Also, it is believed that the proposed house will not have a negative impact on the existing subdivision.

On March 21, 2023, staff mailed out 115 notices to property owners and occupants within 500-feet of the subject property. Staff also sent a notice to the Caruth Lakes Homeowner's Association (HOA),

which is the only HOAs or Neighborhood Organizations within 1,500-feet of the subject property participating in the Neighborhood Notification Program. Staff received two (2) notices from one (1) property owner in favor of the applicant's request. Also, the Planning & Zoning Commission has unanimously voted to recommend approval of this request.

Mayor Fowler opened the public hearing, but no one wished to come forth and speak, so he closed the Public Hearing.

Councilmember Lewis moved to approve Z2023-017. Councilmember Campbell seconded the motion.

Councilmember Daniels asked the city engineer about the water runoff, as was mentioned in one of the 'notices' the city received back following the notification process. Ms. Amy Williams generally indicated that when they turn in their building plans, they will have to turn in a grading plan. In these older subdivisions, the lots drain 'lot to lot,' and so the water will have to continue to drain as it currently drains. She indicated that the home's downspouts can be pointed towards the back or the front of the lot. Ms. Williams indicated that the person who submitted the notice expressing concern about water drainage does live 'downstream' of this location. So that water has always gone towards their lots. So staff will ask that the downspouts be configured to face either the back or the front of the property so that way the water will at least go across part of the yard before it gets into the property downstream.

There being no further discussion, the ordinance caption was read as follows:

CITY OF ROCKWALL ORDINANCE NO. <u>23-XX</u> SPECIFIC USE PERMIT NO. <u>S-2XX</u>

AN ORDINANCE OF THE CITY COUNCIL OF THE CITY OF ROCKWALL, TEXAS, AMENDING THE UNIFIED DEVELOPMENT CODE (UDC) [ORDINANCE NO. 20-02] OF THE CITY OF ROCKWALL, ROCKWALL COUNTY, TEXAS, AS PREVIOUSLY AMENDED, SO AS TO GRANT A SPECIFIC USE PERMIT (SUP) FOR *RESIDENTIAL INFILL IN AN ESTABLISHED SUBDIVISION* TO ALLOW THE CONSTRUCTION OF A SINGLE-FAMILY HOME ON A 0.16-ACRE PARCEL OF LAND, IDENTIFIED AS LOT 11, BLOCK C, FOREE ADDITION, CITY OF ROCKWALL, ROCKWALL COUNTY, TEXAS; AND MORE SPECIFICALLY DESCRIBED AND DEPICTED IN *EXHIBIT 'A'* OF THIS ORDINANCE; PROVIDING FOR SPECIAL CONDITIONS; PROVIDING FOR A PENALTY OF FINE NOT TO EXCEED THE SUM OF TWO THOUSAND DOLLARS (\$2,000.00) FOR EACH OFFENSE; PROVIDING FOR A SEVERABILITY CLAUSE; PROVIDING FOR A REPEALER CLAUSE; PROVIDING FOR AN EFFECTIVE DATE.

The motion to approve passed by a vote of 6 ayes with 1 absence (Moeller).

5. **Z2023-019** - Hold a public hearing to discuss and consider the approval of an **ordinance** for a <u>Text Amendment</u> to Article 04, *Permissible Uses*, and Article 13, *Definitions*, of the Unified Development Code (UDC) to create a *Credit Access Business* land use, and take any action necessary **(1st Reading)**.

Mr. Miller, Planning Director, provided brief background information concerning this agenda item. Mr. Miller explained that the city council previously directed staff to look into adding a 'credit access business land use' to the city's use charts. Examples of these types of businesses are auto title loan and payday lending. Currently there are only two businesses in Rockwall that fall under this land use category. Typically they tend to like to congregate in shopping centers and along major roadways. He generally explained that our city is not looking to overly restrict these types of business; however, the city is attempting to specifically identify where, within the city, that these types of business can be established. Staff did put notice of this public hearing / case into the newspaper as required by state law. In addition, the P&Z Commission did unanimously recommend approval of this item.

Mayor Fowler opened the public hearing but then closed it, as no one was present to speak.

Councilmember Johannesen moved to approve Z2023-019. Councilmember Lewis seconded the motion. The ordinance caption was read as follows:

CITY OF ROCKWALL ORDINANCE NO. <u>23-XX</u>

AN ORDINANCE OF THE CITY COUNCIL OF THE CITY OF ROCKWALL, TEXAS, AMENDING THE UNIFIED DEVELOPMENT CODE [ORDINANCE NO. 20-02] OF THE CITY OF ROCKWALL, AS HERETOFORE AMENDED, BY AMENDING ARTICLE 04, PERMISSIBLE USES, AND ARTICLE 13, DEFINITIONS, AS DEPCITED IN EXHIBIT 'A' OF THIS ORDINANCE; PROVIDING FOR A PENALTY OF FINE NOT TO EXCEED THE SUM OF TWO THOUSAND DOLLARS (\$2,000.00) FOR EACH OFFENSE; PROVIDING FOR A SEVERABILITY CLAUSE; PROVIDING FOR A REPEALER CLAUSE; PROVIDING FOR AN EFFECTIVE DATE.

The motion to approve this item passed by a vote of 6 ayes with 1 absence (Moeller).

6. **Z2023-020** - Hold a public hearing to discuss and consider the approval of an **ordinance** for an <u>Amendment</u> to the Comprehensive Plan for the purpose of adopting changes to the Master Thoroughfare Plan contained in Appendix 'C', *Maps*, and take any action necessary **(1st Reading)**.

Planning Director, Ryan Miller indicated that on January 10, 2022, the City of Rockwall entered into a Professional Services Engineering Contract with Freese and Nichols, Inc. to review the City's Master Thoroughfare Plan (MTP) and provide recommendations concerning the classification of the City's roadways. Due to some issues concerning the North Central Texas Council of Government's (NCTOG's) regional model, the project was delayed; however, on February 28, 2023, the City's consultant provided staff with the final recommendations, and their memorandum has been provided to the City Council. On March 20, 2023, the City Council reviewed these changes and directed staff to proceed with amending the Comprehensive Plan in accordance with the City's Charter and the Texas Local Government Code. In accordance with this direction, staff has sent out a 15-day notice to the Rockwall Herald Banner in accordance with all applicable state laws and Section 02.03(A)(3) of Article 11, Development Applications and Review Procedures, of the Unified Development Code (UDC), and taken the proposed amendment to the Planning and Zoning Commission for a recommendation. On April 11, 2023, the Planning and Zoning Commission for a recommendation. On April 11, 2023, the Planning and Zoning Commission approved a motion to recommend approval of the amendment by a vote of 6-0, with Commissioner Womble absent.

Mayor Fowler opened the public hearing but then closed it, as no one was present to speak.

Councilmember Lewis moved to approve Z2023-010. Councilmember Campbell seconded the motion. The ordinance caption was read as follows:

CITY OF ROCKWALL ORDINANCE NO. <u>23-XX</u>

AN ORDINANCE OF THE CITY COUNCIL OF THE CITY OF ROCKWALL, TEXAS, ADOPTING REVISIONS TO THE MASTER THOROUGHFARE PLAN CONTAINED WITHIN THE OURHOMETOWN VISION 2040 COMPREHENSIVE PLAN IN ACCORDANCE WITH THE CITY'S HOME RULE CHARTER.

The motion to approve passed unanimously of Council present (Moeller – absent).

XII. ACTION ITEMS

 Discuss and consider the approval of an ordinance amending Article IV, Noise, of Chapter 16, Environment, of the Municipal Code of Ordinances for the purpose of extending the applicability of this section, and take any action necessary. (1st Reading) Mr. Miller, Planning Director, explained that the proposed ordinance would extend the city's noise related regulations into the extraterritorial jurisdiction by 500'. Mr. Miller further shared that the city attorney has reviewed the draft ordinance, and he has provided input regarding its contents. At the request of Councilmember Jorif, Mr. Miller further explained that state law allows a city to extend nuisance-related ordinances into the extraterritorial jurisdiction (ETJ) by up to 5,000 feet. So, again - this ordinance will extend the city's noise ordinance in to the ETJ area by 500'.

Councilmember Daniels generally shared that he would like to see the city's impacted residents and The Northside Bar & Grill owners get together to sit down and talk to each other and try and satisfactorily resolve these issues and concerns. At this point, he personally feels he does not have a sufficient amount of information to make an informed decision concerning this draft ordinance. So he would like to table action concerning this ordinance. Mayor Fowler shared that he wonders 'what level of compliance' is acceptable. The city and city staff can insert certain decibel levels into an ordinance, but – to some extent – that is arbitrary. The business owner has a right to own and operate the business. Also, the neighbors have a right to have quiet, but some level of music might be okay. He, like Councilmember Daniels, encouraged the impacted parties to get together in a room – perhaps with an arbitrator – to discuss the various concerns and try to come to an amicable resolution.

Councilmember Jorif pointed out that this ordinance would not only impact this particular area of the city's ETJ but also all of the ETJ surrounding the entirety of the city's city limits. He also strongly encouraged the parties to get together and attempt to work out the concerns on their own. He also does not feel he has enough information to make an informed decision at this point. He too prefers to table this item and allow for additional discussions to take place between those impacted (the neighbors and the business owners). Mayor Pro Tem Johannesen generally expressed that he prefers to not have government involvement, when possible. He too seemed to generally agree that he prefers to not take any action this evening on this proposed ordinance.

Councilmember Jorif indicated that he is willing to sit down with the neighbors and with the business owner(s) of The Northside Bar and Grill to try and mediate the various concerns and arrive at a mutually amicable resolution to concerns expressed by both sides.

Council took no formal action concerning this agenda item.

Public Hearing item were addressed next.

XIV. ADJOURNMENT

Mayor Fowler adjourned the meeting at 7:46 p.m.

PASSED AND APPROVED BY THE CITY COUNCIL OF THE CITY OF ROCKWALL, TEXAS ON THIS <u>1st</u> DAY OF <u>MAY</u>, <u>2023</u>.

KEVIN FOWLER, MAYOR

ATTEST:

KRISTY TEAGUE, CITY SECRETARY

CITY OF ROCKWALL

ORDINANCE NO. 23-27

SPECIFIC USE PERMIT NO. S-302

AN ORDINANCE OF THE CITY COUNCIL OF THE CITY OF ROCKWALL, TEXAS. AMENDING THE UNIFIED DEVELOPMENT CODE (UDC) [ORDINANCE NO. 20-02] OF THE CITY OF ROCKWALL, ROCKWALL COUNTY, TEXAS, AS PREVIOUSLY AMENDED, SO AS TO GRANT A SPECIFIC USE PERMIT (SUP) FOR RESIDENTIAL INFILL IN AN ESTABLISHED SUBDIVISION TO ALLOW THE CONSTRUCTION OF A SINGLE-FAMILY HOME ON A 1.0620-ACRE PARCEL OF LAND, **IDENTIFIED AS LOT 22 OF THE CANUP ADDITION, CITY OF** ROCKWALL, ROCKWALL COUNTY, TEXAS; AND MORE SPECIFICALLY DESCRIBED AND DEPICTED IN EXHIBIT 'A' THIS **ORDINANCE:** PROVIDING FOR **SPECIAL** OF CONDITIONS; PROVIDING FOR A PENALTY OF FINE NOT TO EXCEED THE SUM OF TWO THOUSAND DOLLARS (\$2,000.00) FOR EACH OFFENSE; PROVIDING FOR A SEVERABILITY CLAUSE: PROVIDING FOR Α **REPEALER CLAUSE: PROVIDING FOR AN EFFECTIVE DATE.**

WHEREAS, the City has received a request by Julius Waffer for the approval of a <u>Specific Use</u> <u>Permit (SUP)</u> for Residential Infill in an Established Subdivision for the purpose of constructing a single-family home on a 1.0620-acre parcel of land identified as Lot 22 of the Canup Addition, City of Rockwall, Rockwall County, Texas, zoned Single-Family 7 (SF-7) District, addressed as 512 Dickey Street, and being more specifically described and depicted in *Exhibit 'A'* of this ordinance, which herein after shall be referred to as the *Subject Property* and incorporated by reference herein; and

WHEREAS, the Planning and Zoning Commission of the City of Rockwall and the governing body of the City of Rockwall, in compliance with the laws of the State of Texas and the ordinances of the City of Rockwall, have given the requisite notices by publication and otherwise, and have held public hearings and afforded a full and fair hearing to all property owners generally, and to all persons interested in and situated in the affected area and in the vicinity thereof, the governing body in the exercise of its legislative discretion has concluded that the Unified Development Code (UDC) [Ordinance No. 20-02] of the City of Rockwall should be amended as follows:

NOW, THEREFORE, **BE IT ORDAINED** by the City Council of the City of Rockwall, Texas;

SECTION 1. That the Unified Development Code (UDC) [Ordinance No. 20-02] of the City of Rockwall, as heretofore amended, be and the same is hereby amended so as to grant a Specific Use Permit (SUP) for *Residential Infill in an Established Subdivision* to allow for the construction of a single-family home in an established subdivision in accordance with Article 04, *Permissible Uses*, of the Unified Development Code (UDC) [Ordinance No. 20-02] on the Subject Property; and,

SECTION 2. That the Specific Use Permit (SUP) shall be subject to the requirements set forth in Subsection 03.01, *General Residential District Standards*, and Subsection 03.09, *Single-Family 7 (SF-7) District*, of Article 05, *District Development Standards*, of the Unified Development Code

(UDC) [Ordinance No. 20-02] -- as heretofore amended and may be amended in the future -- and with the following conditions:

2.1 OPERATIONAL CONDITIONS

The following conditions pertain to the construction of a single-family home on the *Subject Property* and conformance to these operational conditions are required:

- 1) The development of the *Subject Property* shall generally conform to the <u>Residential Plot Plan</u> as depicted in *Exhibit* 'A' of this ordinance.
- 2) The construction of a single-family home on the *Subject Property* shall generally conform to the *Building Elevations* depicted in *Exhibit 'B'* of this ordinance.
- 3) Once construction of the single-family home has been completed, inspected, and accepted by the City of Rockwall, this Specific Use Permit (SUP) shall expire, and no further action by the property owner shall be required.

2.2 COMPLIANCE

Approval of this ordinance in accordance with Subsection 02.02, *Specific Use Permits (SUP)* of Article 11, *Development Applications and Review Procedures*, of the Unified Development Code (UDC) will require the *Subject Property* to comply with the following:

 Upon obtaining a *Building Permit*, should the contractor operating under the guidelines of this ordinance fail to meet the minimum operational requirements set forth herein and outlined in the Unified Development Code (UDC), the City may (*after proper notice*) initiate proceedings to revoke the Specific Use Permit (SUP) in accordance with Subsection 02.02(F), *Revocation*, of Article 11, *Development Applications and Revision Procedures*, of the Unified Development Code (UDC) [Ordinance No. 20-02].

SECTION 3. That the official zoning map of the City be corrected to reflect the changes in zoning described herein.

SECTION 4. That all ordinances of the City of Rockwall in conflict with the provisions of this ordinance be, and the same are hereby repealed to the extent of that conflict.

SECTION 5. Any person, firm, or corporation violating any of the provisions of this ordinance shall be deemed guilty of a misdemeanor and upon conviction shall be punished by a penalty of fine not to exceed the sum of *TWO THOUSAND DOLLARS (\$2,000.00)* for each offence and each and every day such offense shall continue shall be deemed to constitute a separate offense.

SECTION 6. If any section or provision of this ordinance or the application of that section or provision to any person, firm, corporation, situation or circumstance is for any reason judged invalid, the adjudication shall not affect any other section or provision of this ordinance or the application of any other section or provision to any other person, firm, corporation, situation or circumstance, and the City Council declares that it would have adopted the valid portions and applications of the ordinance without the invalid parts and to this end the provisions of this ordinance shall remain in full force and effect.

SECTION 7. That this ordinance shall take effect immediately from and after its passage.

PASSED AND APPROVED BY THE CITY COUNCIL OF THE CITY OF ROCKWALL, TEXAS, THIS THE 1^{st} DAY OF MAY, 2023.

Kevin Fowler, Mayor

ATTEST:

Kristy Teague, City Secretary


APPROVED AS TO FORM:

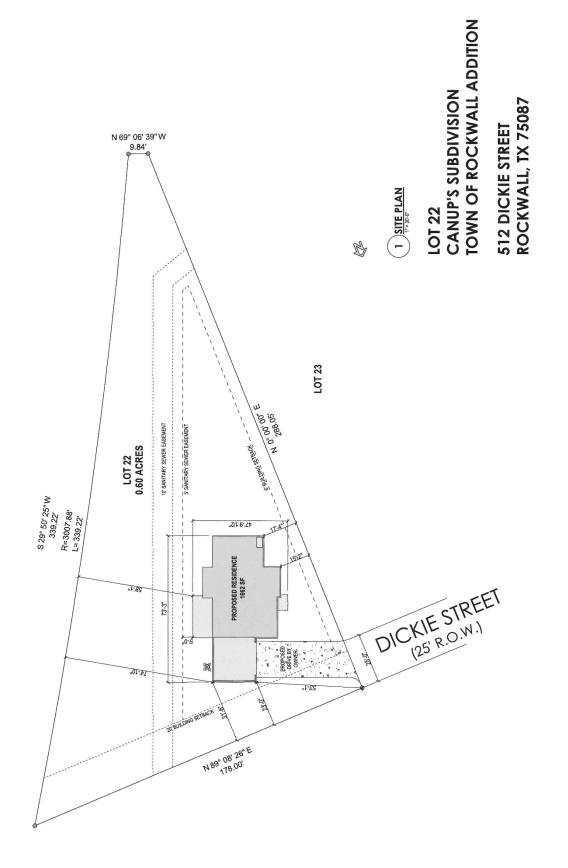
Frank J. Garza, City Attorney

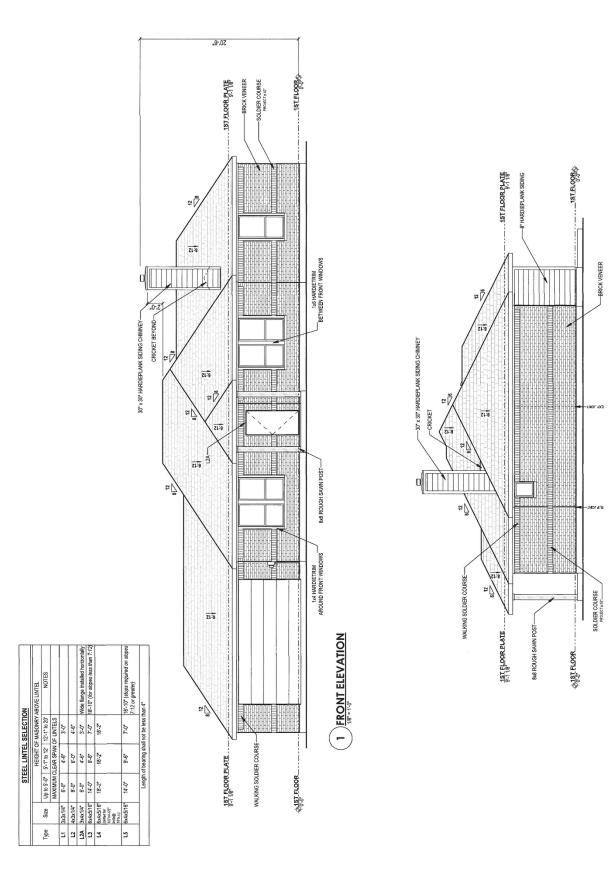
1st Reading: <u>April 17, 2023</u>

2nd Reading: <u>May 1, 2023</u>

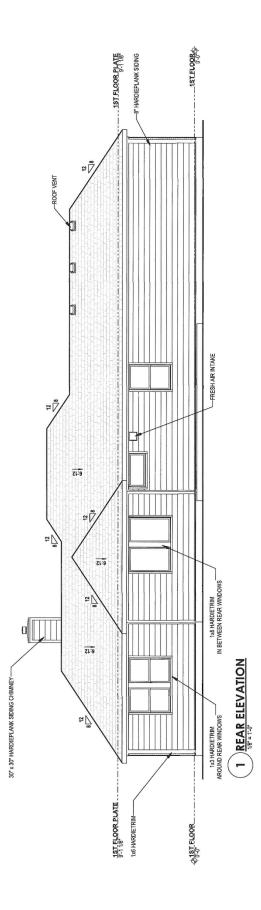
<u>Address:</u> 512 Dickey Street <u>Legal Description:</u> Lot 22, Canup Addition

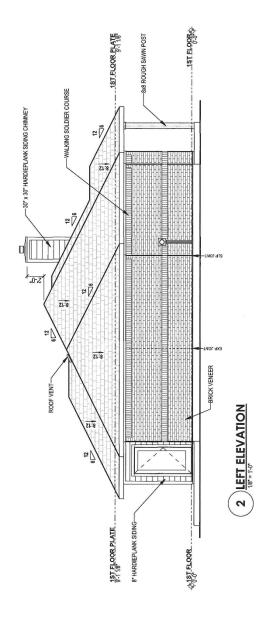






2 RIGHT ELEVATION





CITY OF ROCKWALL

ORDINANCE NO. 23-28

SPECIFIC USE PERMIT NO. <u>S-303</u>

AN ORDINANCE OF THE CITY COUNCIL OF THE CITY OF ROCKWALL, TEXAS, AMENDING PLANNED DEVELOPMENT DISTRICT 75 (PD-75) [ORDINANCE NO. 16-01] AND THE UNIFIED DEVELOPMENT CODE (UDC) [ORDINANCE NO. 20-02] OF THE CITY OF ROCKWALL, ROCKWALL COUNTY, TEXAS, AS PREVIOUSLY AMENDED, SO AS TO GRANT A SPECIFIC USE PERMIT (SUP) FOR RESIDENTIAL INFILL IN AN **ESTABLISHED** ALLOW SUBDIVISION то THE CONSTRUCTION OF A SINGLE-FAMILY HOME ON A 0.1690-ACRE PARCEL OF LAND, IDENTIFIED AS LOT 1290 OF THE LAKE ROCKWALL ESTATES #2 ADDITION. CITY OF ROCKWALL, ROCKWALL COUNTY, TEXAS; AND MORE SPECIFICALLY DESCRIBED AND DEPICTED IN EXHIBIT 'A' OF THIS **ORDINANCE**; PROVIDING FOR SPECIAL CONDITIONS; PROVIDING FOR A PENALTY OF FINE NOT TO EXCEED THE SUM OF TWO THOUSAND DOLLARS (\$2,000.00) FOR EACH OFFENSE: PROVIDING FOR A SEVERABILITY CLAUSE: PROVIDING FOR Α **REPEALER CLAUSE: PROVIDING FOR AN EFFECTIVE DATE.**

WHEREAS, the City has received a request by Martha Balleza and Ana Quezada for the approval of a <u>Specific Use Permit (SUP)</u> for Residential Infill in an Established Subdivision for the purpose of constructing a single-family home on a 0.1690-acre parcel of land identified as Lot 1290 of the Lake Rockwall Estates #2 Addition, City of Rockwall, Rockwall County, Texas, zoned Planned Development District 75 (PD-75) for Single-Family 7 (SF-7) District land uses, addressed as 223 Russell Drive, and being more specifically described and depicted in *Exhibit* 'A' of this ordinance, which herein after shall be referred to as the *Subject Property* and incorporated by reference herein; and

WHEREAS, the Planning and Zoning Commission of the City of Rockwall and the governing body of the City of Rockwall, in compliance with the laws of the State of Texas and the ordinances of the City of Rockwall, have given the requisite notices by publication and otherwise, and have held public hearings and afforded a full and fair hearing to all property owners generally, and to all persons interested in and situated in the affected area and in the vicinity thereof, the governing body in the exercise of its legislative discretion has concluded that Planned Development District 75 (PD-75) [*Ordinance No. 16-01*] and the Unified Development Code (UDC) [*Ordinance No. 20-02*] of the City of Rockwall should be amended as follows:

NOW, THEREFORE, BE IT ORDAINED by the City Council of the City of Rockwall, Texas;

SECTION 1. That Planned Development District 75 (PD-75) [*Ordinance No. 16-01*] and the Unified Development Code (UDC) [*Ordinance No. 20-02*] of the City of Rockwall, as heretofore amended, be and the same is hereby amended so as to grant a Specific Use Permit (SUP) for *Residential Infill in an Established Subdivision* to allow for the construction of a single-family home in an established subdivision in accordance with Article 04, *Permissible Uses*, of the Unified Development Code (UDC) [*Ordinance No. 20-02*] on the *Subject Property*; and,

SECTION 2. That the Specific Use Permit (SUP) shall be subject to the requirements set forth in Planned Development District 75 (PD-75) [*Ordinance No. 16-01*] and Subsection 03.01, *General Residential District Standards*, and Subsection 03.09, *Single-Family 7 (SF-7) District*, of Article 05, *District Development Standards*, of the Unified Development Code (UDC) [*Ordinance No. 20-02*] -- as heretofore amended and may be amended in the future -- and with the following conditions:

2.1 OPERATIONAL CONDITIONS

The following conditions pertain to the construction of a single-family home on the *Subject Property* and conformance to these operational conditions are required:

- 1) The development of the *Subject Property* shall generally conform to the <u>Residential Plot Plan</u> as depicted in *Exhibit 'A'* of this ordinance.
- 2) The construction of a single-family home on the *Subject Property* shall generally conform to the *Building Elevations* depicted in *Exhibit 'B'* of this ordinance.
- 3) Once construction of the single-family home has been completed, inspected, and accepted by the City of Rockwall, this Specific Use Permit (SUP) shall expire, and no further action by the property owner shall be required.

2.2 COMPLIANCE

Approval of this ordinance in accordance with Subsection 02.02, *Specific Use Permits (SUP)* of Article 11, *Development Applications and Review Procedures*, of the Unified Development Code (UDC) will require the *Subject Property* to comply with the following:

 Upon obtaining a *Building Permit*, should the contractor operating under the guidelines of this ordinance fail to meet the minimum operational requirements set forth herein and outlined in the Unified Development Code (UDC), the City may (*after proper notice*) initiate proceedings to revoke the Specific Use Permit (SUP) in accordance with Subsection 02.02(F), *Revocation*, of Article 11, *Development Applications and Revision Procedures*, of the Unified Development Code (UDC) [Ordinance No. 20-02].

SECTION 3. That the official zoning map of the City be corrected to reflect the changes in zoning described herein.

SECTION 4. That all ordinances of the City of Rockwall in conflict with the provisions of this ordinance be, and the same are hereby repealed to the extent of that conflict.

SECTION 5. Any person, firm, or corporation violating any of the provisions of this ordinance shall be deemed guilty of a misdemeanor and upon conviction shall be punished by a penalty of fine not to exceed the sum of *TWO THOUSAND DOLLARS (\$2,000.00)* for each offence and each and every day such offense shall continue shall be deemed to constitute a separate offense.

SECTION 6. If any section or provision of this ordinance or the application of that section or provision to any person, firm, corporation, situation or circumstance is for any reason judged invalid, the adjudication shall not affect any other section or provision of this ordinance or the application of any other section or provision to any other person, firm, corporation, situation or circumstance, and the City Council declares that it would have adopted the valid portions and applications of the

ordinance without the invalid parts and to this end the provisions of this ordinance shall remain in full force and effect.

SECTION 7. That this ordinance shall take effect immediately from and after its passage.

PASSED AND APPROVED BY THE CITY COUNCIL OF THE CITY OF ROCKWALL, TEXAS, THIS THE 1^{st} DAY OF MAY, 2023.

Kevin Fowler, Mayor

ATTEST:

Kristy Teague, City Secretary

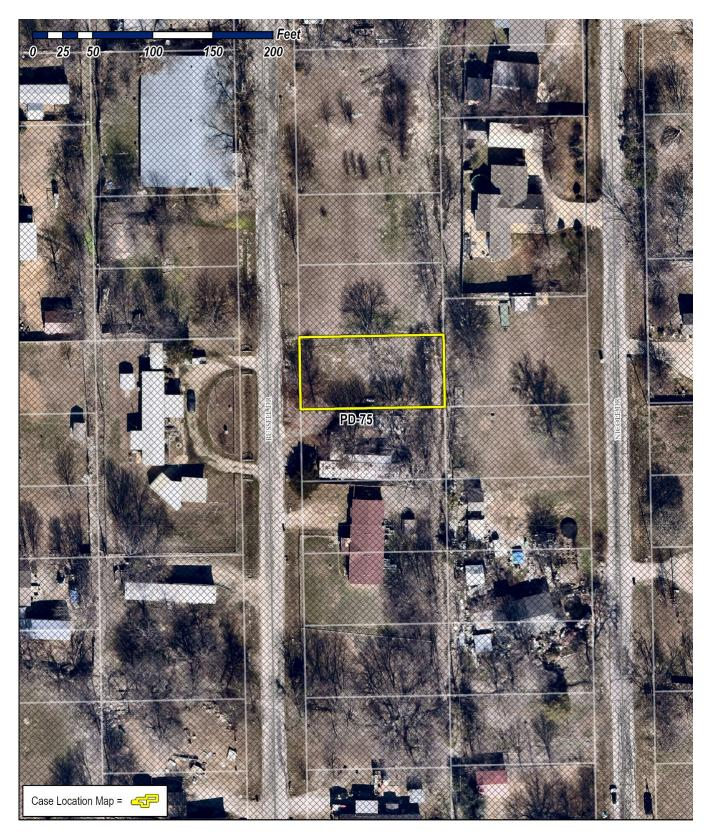
APPROVED AS TO FORM:

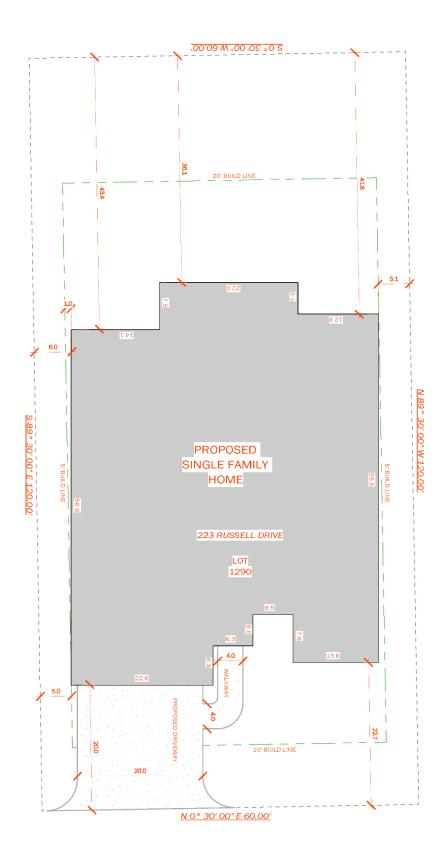
Frank J. Garza, City Attorney

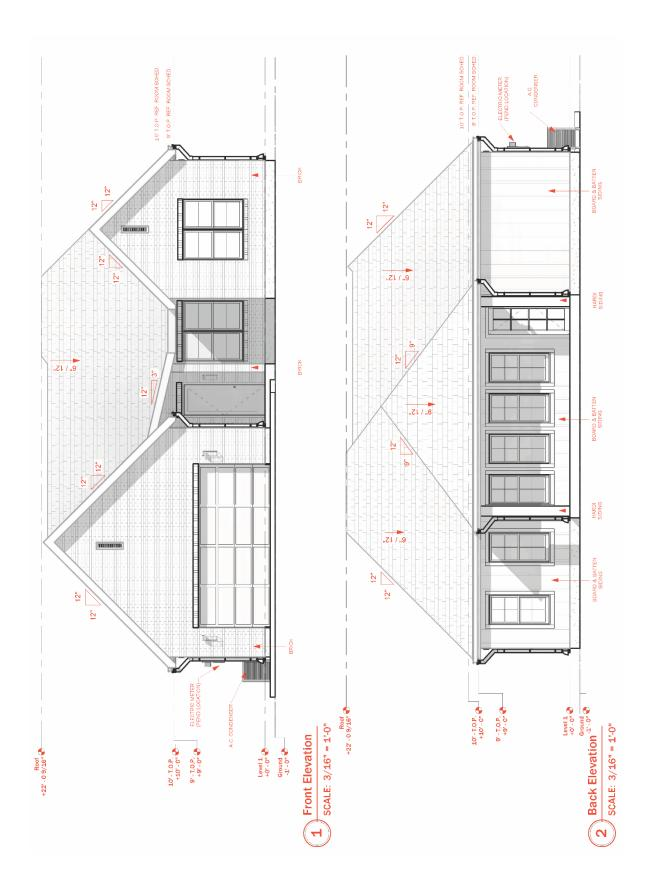
1st Reading: <u>April 17, 2023</u>

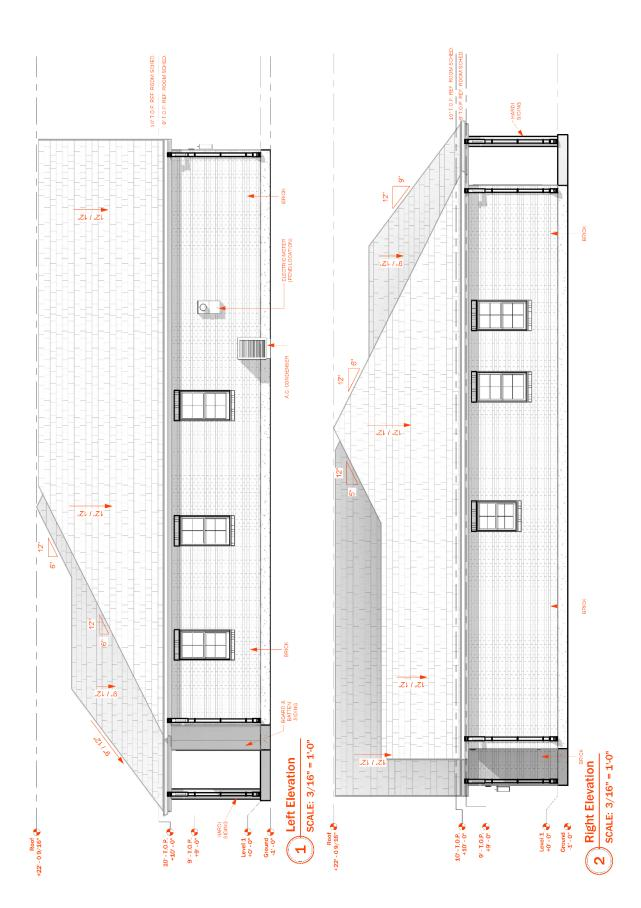
2nd Reading: <u>May 1, 2023</u>

<u>Address:</u> 223 Russell Drive <u>Legal Description:</u> Lot 1290 of the Lake Rockwall Estates #2 Addition









CITY OF ROCKWALL

ORDINANCE NO. 23-29

SPECIFIC USE PERMIT NO. S-304

AN ORDINANCE OF THE CITY COUNCIL OF THE CITY OF ROCKWALL, TEXAS, AMENDING THE UNIFIED DEVELOPMENT CODE (UDC) [ORDINANCE NO. 20-02] OF THE CITY OF ROCKWALL, ROCKWALL COUNTY, TEXAS, AS PREVIOUSLY AMENDED, SO AS TO GRANT A SPECIFIC USE PERMIT (SUP) FOR RESIDENTIAL INFILL IN AN ESTABLISHED SUBDIVISION TO ALLOW THE CONSTRUCTION OF A SINGLE-FAMILY HOME ON A 0.16-ACRE PARCEL OF LAND, IDENTIFIED AS LOT 11, BLOCK C, FOREE ADDITION, CITY OF ROCKWALL, ROCKWALL COUNTY, TEXAS; AND MORE SPECIFICALLY DESCRIBED AND DEPICTED IN EXHIBIT 'A' THIS **ORDINANCE:** PROVIDING FOR **SPECIAL** OF CONDITIONS; PROVIDING FOR A PENALTY OF FINE NOT TO EXCEED THE SUM OF TWO THOUSAND DOLLARS (\$2,000.00) FOR EACH OFFENSE; PROVIDING FOR A SEVERABILITY CLAUSE: PROVIDING FOR Α **REPEALER CLAUSE; PROVIDING FOR AN EFFECTIVE DATE.**

WHEREAS, the City has received a request by Javier Silva of the JMS Custom Homes, LLC on behalf of the Nixon Estate for the approval of a <u>Specific Use Permit (SUP)</u> for Residential Infill in an Established Subdivision on a 0.16-acre parcel of land identified as Lot 11, Block C, of the Foree Addition, City of Rockwall, Rockwall County, Texas, zoned Single-Family 7 (SF-7) District, addressed as 711 Parks Avenue, and being more specifically described and depicted in Exhibit 'A' of this ordinance, which herein after shall be referred to as the Subject Property and incorporated by reference herein; and

WHEREAS, the Planning and Zoning Commission of the City of Rockwall and the governing body of the City of Rockwall, in compliance with the laws of the State of Texas and the ordinances of the City of Rockwall, have given the requisite notices by publication and otherwise, and have held public hearings and afforded a full and fair hearing to all property owners generally, and to all persons interested in and situated in the affected area and in the vicinity thereof, the governing body in the exercise of its legislative discretion has concluded that the Unified Development Code (UDC) [Ordinance No. 20-02] of the City of Rockwall should be amended as follows:

NOW, THEREFORE, **BE IT ORDAINED** by the City Council of the City of Rockwall, Texas;

SECTION 1. That the Unified Development Code (UDC) [Ordinance No. 20-02] of the City of Rockwall, as heretofore amended, be and the same is hereby amended so as to grant a Specific Use Permit (SUP) for *Residential Infill in an Established Subdivision* to allow for the construction of a single-family home in an established subdivision in accordance with Article 04, *Permissible Uses*, the Unified Development Code (UDC) [Ordinance No. 20-02] on the Subject Property; and,

SECTION 2. That the Specific Use Permit (SUP) shall be subject to the requirements set forth in Subsection 03.01, *General Residential District Standards*, and Subsection 03.07, *Single-Family 7 (SF-7) District*, of Article 05, *District Development Standards*, of the Unified Development Code (UDC) [Ordinance No. 20-02] -- as heretofore amended and may be amended in the future -- and

with the following conditions:

2.1 OPERATIONAL CONDITIONS

The following conditions pertain to the construction of a single-family home on the *Subject Property* and conformance to these operational conditions are required:

- 1) The development of the *Subject Property* shall generally conform to the <u>Residential Plot Plan</u> as depicted in *Exhibit 'B'* of this ordinance.
- 2) The construction of a single-family home on the *Subject Property* shall generally conform to the *Building Elevations* depicted in *Exhibit 'C'* of this ordinance.
- 3) Once construction of the single-family home has been completed, inspected, and accepted by the City of Rockwall, this Specific Use Permit (SUP) shall expire, and no further action by the property owner shall be required.

2.2 COMPLIANCE

Approval of this ordinance in accordance with Subsection 02.02, *Specific Use Permits (SUP)* of Article 11, *Development Applications and Review Procedures,* of the Unified Development Code (UDC) will require the *Subject Property* to comply with the following:

 Upon obtaining a *Building Permit*, should the contractor operating under the guidelines of this ordinance fail to meet the minimum operational requirements set forth herein and outlined in the Unified Development Code (UDC), the City may (*after proper notice*) initiate proceedings to revoke the Specific Use Permit (SUP) in accordance with Subsection 02.02(F), *Revocation*, of Article 11, *Development Applications and Revision Procedures*, of the Unified Development Code (UDC) [Ordinance No. 20-02].

SECTION 3. That the official zoning map of the City be corrected to reflect the changes in zoning described herein.

SECTION 4. That all ordinances of the City of Rockwall in conflict with the provisions of this ordinance be, and the same are hereby repealed to the extent of that conflict.

SECTION 5. Any person, firm, or corporation violating any of the provisions of this ordinance shall be deemed guilty of a misdemeanor and upon conviction shall be punished by a penalty of fine not to exceed the sum of *TWO THOUSAND DOLLARS (\$2,000.00)* for each offence and each and every day such offense shall continue shall be deemed to constitute a separate offense.

SECTION 6. If any section or provision of this ordinance or the application of that section or provision to any person, firm, corporation, situation or circumstance is for any reason judged invalid, the adjudication shall not affect any other section or provision of this ordinance or the application of any other section or provision to any other person, firm, corporation, situation or circumstance, and the City Council declares that it would have adopted the valid portions and applications of the ordinance without the invalid parts and to this end the provisions of this ordinance shall remain in full force and effect.

SECTION 7. That this ordinance shall take effect immediately from and after its passage.

PASSED AND APPROVED BY THE CITY COUNCIL OF THE CITY OF ROCKWALL, TEXAS, THIS THE 1st DAY OF MAY, 2023.

Kevin Fowler, Mayor

ATTEST:

Kristy Teague, City Secretary

APPROVED AS TO FORM:

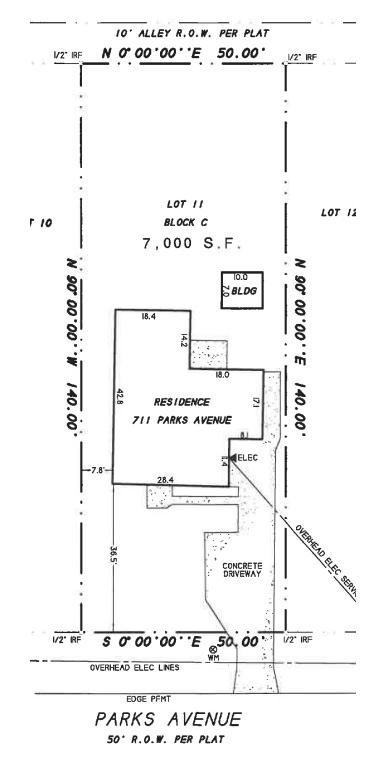
Frank J. Garza, City Attorney

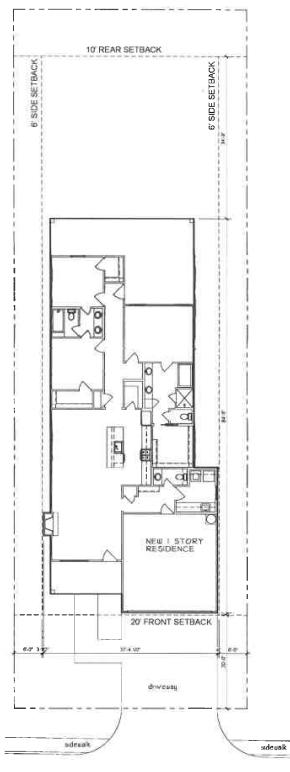
1st Reading: <u>April 17, 2023</u>

2nd Reading: <u>May 1, 2023</u>

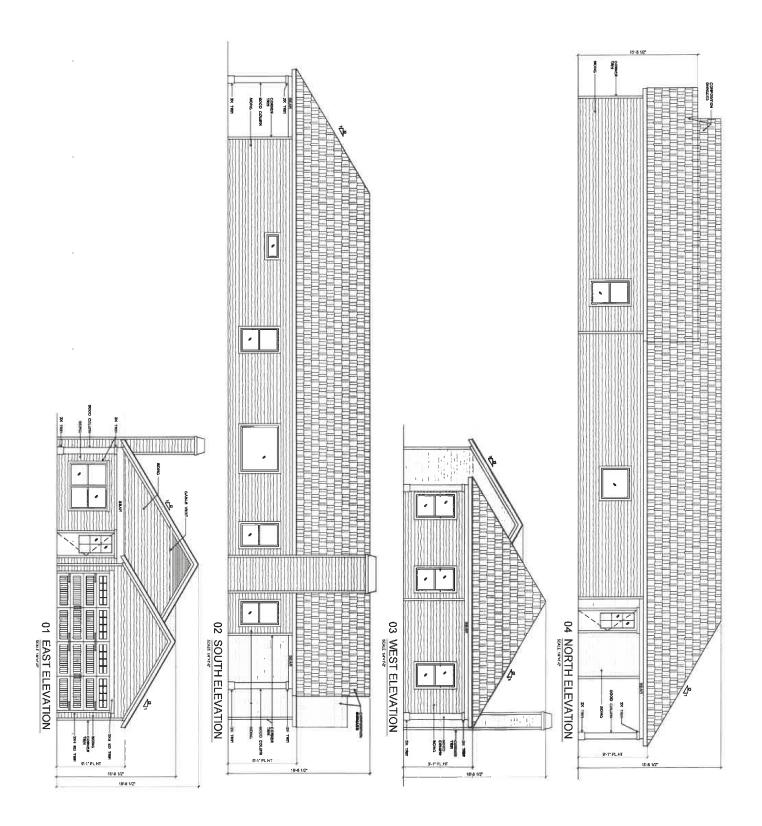
Address: 711 Parks Avenue

Legal Description: Lot 11, Block C, Foree Addition





PARKS AVE.



CITY OF ROCKWALL

ORDINANCE NO. 23-30

AN ORDINANCE OF THE CITY COUNCIL OF THE CITY OF ROCKWALL, TEXAS, AMENDING THE UNIFIED DEVELOPMENT CODE [ORDINANCE NO. 20-02] OF THE CITY OF ROCKWALL, AS HERETOFORE AMENDED, BY AMENDING ARTICLE 04, PERMISSIBLE USES, AND ARTICLE 13, DEFINITIONS, AS DEPCITED IN EXHIBIT 'A' OF THIS ORDINANCE; PROVIDING FOR A PENALTY OF FINE NOT TO EXCEED THE SUM OF TWO THOUSAND DOLLARS (\$2,000.00) FOR EACH OFFENSE; PROVIDING FOR A SEVERABILITY CLAUSE; PROVIDING FOR A REPEALER CLAUSE; PROVIDING FOR AN EFFECTIVE DATE.

WHEREAS, an amendment to the City of Rockwall's Unified Development Code [*Ordinance No. 20-02*] has been initiated by the City Council of the City of Rockwall to amend Article 04, *Permissible Uses*, and Article 13, *Definitions*, of the Unified Development Code [*Ordinance No. 20-02*] to create the *Credit Access Business* land use; and,

WHEREAS, the Planning and Zoning Commission of the City of Rockwall and the governing body of the City of Rockwall in compliance with the laws of the State of Texas and the ordinances of the City of Rockwall have given the requisite notices by publication and otherwise, and have held public hearings and afforded a full and fair hearing to all property owners generally and to all persons interested in and situated in the city's corporate boundaries, and the governing body in the exercise of its legislative discretion, has concluded that the Unified Development Code [*Ordinance No. 20-02*] should be amended as follows:

NOW, THEREFORE, BE IT ORDAINED BY THE CITY COUNCIL OF THE CITY OF ROCKWALL, TEXAS:

SECTION 1. That Article 04, *Permissible Uses*, and Article 13, *Definitions*, of the Unified Development Code [*Ordinance No. 20-02*] of the City of Rockwall, as heretofore amended, be and the same is hereby amended as specifically described in *Exhibit 'A'* of this ordinance;

SECTION 2. That any person, firm, or corporation violating any of the provisions of this ordinance shall be deemed guilty of a misdemeanor and upon conviction shall be punished by a penalty of fine not to exceed the sum of *Two Thousand Dollars (\$2,000.00)* for each offense and each and every day such offense shall continue shall be deemed to constitute a separate offense;

SECTION 3. That if any section, paragraph, or provision of this ordinance or the application of that section, paragraph, or provision to any person, firm, corporation or situation is for any reason judged invalid, the adjudication shall not affect any other section, paragraph, or provision of this ordinance or the application of any other section, paragraph or provision to any other person, firm, corporation or situation, nor shall adjudication affect any other section, paragraph, or provision of the Unified Development Code [*Ordinance No. 20-02*], and the City Council declares that it would have adopted the valid portions and applications of the ordinance without the invalid parts and to this end the provisions for this ordinance are declared to be severable;

SECTION 4. That this ordinance shall take effect immediately from and after its passage.

PASSED AND APPROVED BY THE CITY COUNCIL OF THE CITY OF ROCKWALL, TEXAS, THIS THE 1^{ST} DAY OF MAY, 2023.

Kevin Fowler, Mayor

ATTEST:

Kristy Teague, City Secretary

APPROVED AS TO FORM:

Frank J. Garza, City Attorney

- 1st Reading: <u>April 17, 2023</u>
- 2nd Reading: <u>May 1, 2023</u>

Continued on Next Page ...

from parcel to parcel). A Specific Use Permit (SUP) shall be required for any facility located closer than 1,000-feet.

- (b) Such facilities shall be licensed as a Community Residential Facility under Chapter 508, Parole and Mandatory Supervision, of the Texas Health and Safety Code.
- (7) Public or Private Primary School.
 - (a) Adequate pick-up and drop-off areas shall be provided to ensure that street traffic/neighborhood traffic is not impeded. This shall be determined by the Director of Planning and Zoning or his/her designee at the time of site plan.
- (8) Public or Private Secondary School.
 - (a) The school shall be located on a Minor Collector or larger roadway.
 - (b) Adequate pick-up and drop-off areas shall be provided to ensure that street traffic/neighborhood traffic is not impeded. This shall be determined by the Director of Planning and Zoning or his/her designee at the time of site plan.
- (9) <u>Temporary Education Buildings for a Public or Private School.</u>
 - (a) The City Manager or his/her designee may approve temporary educational buildings for a public school pending the submission of a letter from the independent school district indicating the duration the buildings will remain on-site. The City Manager or his/her designee may also require the temporary buildings to adhere to the procedures and requirements of Subsection 02.03(C)(9)(b) below.
 - (b) All other applications of temporary educational buildings will require a Specific Use Permit (SUP) that shall be approved by the Planning and Zoning Commission and City Council, and that shall include the following operational conditions:
 - (1) The buildings shall be screened from the view of adjacent properties, public right-of-way, and parks and open space by the primary structure or landscape screening that incorporates three (3) tiered screening (i.e. small to mid-sized shrubs, large shrubs or accent trees, and canopy trees).
 - (2) The applicant shall provide a plan indicating the expected phasing-out of all temporary structures.
 - (3) The Specific Use Permit (SUP) shall be valid for a period not to exceed five (5) years.
- (D) Office and Professional Land Uses.
 - (1) <u>Credit Access Business.</u>
 - (a) Any lot or parcel of land with a *Credit Access Business* establishment shall be located a minimum of 1,000-feet from any other lot or parcel of land with another *Credit Access Business*, as measured in a straight line between

the nearest points of one (1) of the lots or parcels of land to the other lot or parcel of land.

(b) A Credit Access Business shall not be located within 500feet of a residentially zoned property, a public or private school, and/or an existing daycare facility.

(1)(2) Financial Institution with Drive-Through.

- (a) Drive-throughs shall not be located on a property adjacent to a residentially zoned or used property. Drive-throughs shall be separated from residentially zoned or used properties by an intervening building or parcel of land.
- (b) Drive-throughs shall not have access to local residential streets.
- (c) Stacking lanes for drive-through service windows shall accommodate at least six (6) standard sized motor vehicles per lane, unless specifically approved by the Planning and Zoning Commission.
- (E) Recreation, Entertainment and Amusement Land Uses.
 - (1) <u>Temporary Carnival, Circus, or Amusement Ride.</u>
 - (a) The duration of these temporary uses shall not exceed 14days.
 - (b) Carnival, circus and amusement ride uses shall be no closer than 300-feet to a residentially zoned or used property unless otherwise approved by the Planning and Zoning Commission and City Council.
 - (c) Such events must obtain a permit from the City of Rockwall.
 - (2) Indoor Commercial Amusement/Recreation.
 - (a) Exemptions to this use include:
 - Skill or coin-operated machines kept in private residences or apartments and used without charge by members of the family or bona fide guests.
 - (2) Skill or coin-operated machines on the premises of religious, charitable, educational or fraternal organizations for the use of members or their guests, and not for private profit, although a charge is made for playing.
 - (3) Billiard or pool tables on the premises of publicly owned facilities.
 - (3) <u>Outdoor Commercial Amusement/Recreation.</u>
 - (a) Outdoor Commercial Amusement/Recreation includes uses that provide outdoor entertainment (e.g. amusement parks, golf courses, outdoor music venues, batting cages, miniature golf etc.), but excludes drive-in movie theaters.
 - (b) Outdoor Commercial Amusement/Recreation includes temporary structures (e.g. tents, canopies, etc.) for events; however, temporary in this case does not include structures intended to serve uses for longer than 14-days.
 - (c) Outdoor Commercial Amusement/Recreation shall be a minimum of 300-feet from all residentially zoned or used

LAND USE SCHEDULE						I	RESID	ENTIA	L DIST	RICTS	6				MIXEI		NON-RESIDENTIAL DISTRICTS					OVERLAY DISTRICTS			
LEGEND: Land Use NOT Permitted P Land Use Permitted By-Right P Land Use Permitted with Conditions S Land Use Permitted Specific Use Permit (SUP) X Land Use Prohibited by Overlay District A Land Use Permitted as an Accessory Use	LAND USE DEFINITION REFERENCE [Reference <u>Article 13, <i>Definitions</i>]</u>	CONDITIONAL USE REFERENCE Reference [Article 04, Permissible Uses]	Agricultural (AG) District	Single Family Estate 1.5 (SFE-1.5) District	Single Family Estate 2.0 (SFE-2.0) District	Single Family Estate 4.0 (SFE-4.0) District	Single Family 1 (SF-1) District	Single Family 16 (SF-16) District	Single Family 10 (SF-10) District	Single Family 8.4 (SF-8.4) District	Single Family 7 (SF-7) District	Zero Lot-Line (ZL-5) District	Two-Family (2F) District	Multi-Family 14 (MF-14) District	Downtown (DT) District	Residential Office (RO) District	Neighborhood Services (NS) District	General Retail (GR) District	Commercial (C) District	Heavy Commercial (HC) District	Light Industrial (LI) District	Heavy Industrial (HI) District	Scenic Overlay (SOV) District	SH-66 Overlay (SH-66) District	IH-30 Overlay (IH-30 OV) District
Congregate Care Facility/Elderly Housing	(7)	<u>(3)</u>												Р	S	S	S	S	S		S				
Crematorium	<u>(8)</u>																				S	Р			
Daycare with Seven (7) or More Children	<u>(9)</u>	<u>(4)</u>	S	S	S	S	S	S	S	S	S	S	S	S	S	S	Р	Р	Р	Р	S	S			
Emergency Ground Ambulance Services	<u>(10)</u>																	Ρ	Р	Р	Р	Р			
Group or Community Home	<u>(11)</u>	<u>(5)</u>	Р	Р	Р	Р	Р	Р	Р	Р	Р	Р	Р	Р		Р	Р	Р							
Government Facility	<u>(12)</u>														S			Ρ	Р	Р	Р	Р			
Halfway House	<u>(13)</u>	<u>(6)</u>														S									
Hospice	<u>(14)</u>													S			Р	Ρ	Р	Р	S	S			
Hospital	<u>(15)</u>																	Ρ	Ρ	Ρ	Р	S			
Public Library, Art Gallery or Museum	<u>(16)</u>														Р	Р	Р	Ρ	Р	Р	Р	Р			
Mortuary or Funeral Chapel	<u>(17)</u>																	Р	Р	Р	Р				
Local Post Office	<u>(18)</u>														Р		Р	Ρ	Р	Ρ	Р	Р			
Regional Post Office	<u>(19)</u>																			Ρ	Р	Р			
Prison/Custodial Institution	<u>(20)</u>																			Р	Р	Р			
Public or Private Primary School	<u>(21)</u>	<u>(7)</u>	S	S	S	S	S	S	S	S	S	S	S	S	S		Р	Р	Р	Р	Р				
Public or Private Secondary School	<u>(22)</u>	<u>(8)</u>	S	S	S	S	S	S	S	S	S	S	S	S	S		Р	Р	Р	Р	Р				
Temporary Education Building for a Public or Private School	<u>(23)</u>	<u>(9)</u>	S	S	S	S	S	S	S	S	S	S	S	S			S	S	S	S					
Rescue Mission or Shelter for the Homeless (24)																				S	Р	Р			
Social Service Provider (Except Rescue Mission or Homeless Shelter)	<u>(25)</u>																	S		Ρ	Р	Ρ			
OFFICE AND PROFESSIONAL LAND USES	2.02(D)	2.03(D)																							
Credit Access Business	<u>(1)</u>	(1)													S		S	S	Ρ	Р	Р	Р			
Financial Institution with Drive-Through	(12)	<u>(42)</u>															S	Р	Р	Р	Р	Р			
Financial Institution without Drive-Through	<u>(42)</u>														Р		Ρ	Ρ	Ρ	Р	Р	Р		7]

LAND USE SCHEDULE			RESIDENTIAL DISTRICTS								MIXED		NON-RESIDENTIAL DISTRICTS						OVERLAY DISTRICTS						
	_																								
LEGEND: Land Use NOT Permitted P Land Use Permitted By-Right P Land Use Permitted with Conditions S Land Use Permitted Specific Use Permit (SUP) X Land Use Prohibited by Overlay District A Land Use Permitted as an Accessory Use	LAND USE DEFINITION REFERENCE [Reference <u>Article 13, <i>Definitions</i>]</u>	CONDITIONAL USE REFERENCE Reference [<u>Article 04, <i>Permissible Uses</i></u>]	Agricultural (AG) District	Single Family Estate 1.5 (SFE-1.5) District	Single Family Estate 2.0 (SFE-2.0) District	Single Family Estate 4.0 (SFE-4.0) District	Single Family 1 (SF-1) District	Single Family 16 (SF-16) District	Single Family 10 (SF-10) District	Single Family 8.4 (SF-8.4) District	Single Family 7 (SF-7) District	Zero Lot-Line (ZL-5) District	Two-Family (2F) District	Multi-Family 14 (MF-14) District	Downtown (DT) District	Residential Office (RO) District	Neighborhood Services (NS) District	General Retail (GR) District	Commercial (C) District	Heavy Commercial (HC) District	Light Industrial (LI) District	Heavy Industrial (HI) District	Scenic Overlay (SOV) District	SH-66 Overlay (SH-66) District	IH-30 Overlay (IH-30 OV) District
Office Building less than 5,000 SF	<u>(23)</u>														Ρ	Ρ	Р	Ρ	Ρ	Р	Ρ	Ρ			!
Office Building 5,000 SF or Greater	<u>(23)</u>														Ρ	S	S	Ρ	Р	Р	Ρ	Ρ			
RECREATION, ENTERTAINMENT AND AMUSEMENT LAND USES	2.02(E)	2.03(E)																							
Temporary Carnival, Circus, or Amusement Ride	(1)	<u>(1)</u>													S		S	Р	Р	Р	Р	Р			
Indoor Commercial Amusement/Recreation	<u>(2)</u>	<u>(2)</u>													S			S	Р	Р	Р	Р			
Outdoor Commercial Amusement/Recreation	(3)	<u>(3)</u>																S	S	Р	S	Р			
Public or Private Community or Recreation Club as an Accessory Use	<u>(4)</u>		S	S	S	S	S	S	S	S	S	S	S	S	S		S	Р	Р	Р	Р	Р			
Private Country Club	<u>(5)</u>		S	S	S	S	S	S	S	S	S	S	S	S			S	S	S	Р	Р	Р		\square	
Golf Driving Range	<u>(6)</u>																S	S	S	Р	Р	Р		$ \square $	
Temporary Fundraising Events by Non-Profit	(7)	<u>(4)</u>	Р	Р	Р	Р	Р	Р	Р	Р	Р	Р	Р	Р	Р	Р	Р	Р	Р	Р	Р	Р			
Indoor Gun Club with Skeet or Target Range	<u>(8)</u>	<u>(5)</u>																S	Р	Р	Р	Р			
Outdoor Gun Club with Skeet or Target Range	<u>(8)</u>		S																	Р		S			
Health Club or Gym	<u>(9)</u>													А	Р		S	Ρ	Р	Р	Р	Ρ			
Private Club, Lodge or Fraternal Organization	<u>(10)</u>	<u>(6)</u>													S		S	S	Р	Р	Р	S			
Private Sports Arena, Stadium, and/or Track	<u>(11)</u>																		S	Р	Р	Р			
Public Park or Playground	<u>(12)</u>		Р	Р	Р	Р	Р	Р	Р	Р	Р	Р	Р	Р	Р		Р	Р	Р	Р	Р	Р		$ \square $	
Sexually Oriented Businesses [Art. XI; CH. 12; Municipal Code]	<u>(13)</u>	<u>(7)</u>																			S	S			
Tennis Courts (i.e. Not Accessory to a Public or Private Country Club)	<u>(14)</u>		S	S	S	S	S	S	S	S	S	S	S	S			S	S	S	Р	Ρ	Ρ			
Theater															Р			S	Р	Р	Р	Р			
RETAIL AND PERSONAL SERVICES LAND USES	2.02(F)	2.03(F)																							
Antique/Collectible Store	<u>(1)</u>														S		S	Р	Ρ	Р					
Astrologer, Hypnotist, or Psychic															S	Ρ	Р	Ρ	Ρ	Р					
Banquet Facility/Event Hall	<u>(3)</u>														S			Ρ	Ρ	Р					

or families with no regular home or residential address. A *Rescue Mission or Shelter for the Homeless* shall house a maximum of 15 individuals for a period not to exceed a maximum of 30-days.

- (25) <u>Social Service Provider (Except Rescue Mission or Shelter for the Homeless)</u>. Any organization operating under a non-profit charter, the activities of which are devoted exclusively to charitable, benevolent, patriotic, employment related, or educational purposes not currently listed elsewhere in <u>Section</u> 01, Land Use Schedule, of Article 04, Permissible Uses.
- (D) Office and Professional Land Uses.
 - (1) <u>Credit Access Business</u>. A Credit Access Business is a business or credit services organization that obtains for a consumer or assists a consumer in obtaining an extension of consumer credit in the form of a deferred presentment transaction or a motor vehicle title loan (or as otherwise defined by Section 393.6001 of the Texas Finance Code).
 - (2) <u>Financial Institution</u>. A facility that is open to the public for the deposit, custody, loan, exchange or issue of money, the extension of credit, and/or facilitating the transmission of funds and that is licensed by the appropriate state or federal agency as a bank, savings and loan association, or credit union. Accessory uses may include automatic teller machines, drive through service, offices, and parking. This excludes bail bonds, pawnshops, payday advance/loan businesses, and motor vehicle title loan businesses.
 - (1)(3) <u>Office Building</u>. A facility that provides executive, management, administrative, or professional services not specifically listed elsewhere in <u>Section 01, Land Use Schedule</u>, <u>of Article 04, Permissible Uses</u>, but not involving the sale of merchandise except as incidental to a permitted use. Typical examples include real estate, insurance, property management, investment, employment, travel, advertising, law, architecture, design, engineering, accounting, call centers, and similar offices. Accessory uses may include cafeterias, health facilities, parking, or other amenities primarily for the use of employees in the firm or building.
- (E) Recreation, Entertainment and Amusement Land Uses.
 - (1) <u>Temporary Carnival, Circus, or Amusement Ride</u>. A temporary, traveling show or exhibition that has no permanent structure or installation, and is intended to attract people to a site where there may or may not be an admission charge. These activities include: carnivals, circuses, rides, entertainment, gaming booths, food stands, exhibitions, and animal displays. Outdoor or indoor commercial amusement provided on a temporary basis.
 - (2) <u>Indoor Commercial Amusement/Recreation</u>. Any enterprise whose main purpose is to provide the general public with a variety of amusing or entertaining activities, including such activities as skating rinks, bowling alleys, video arcades, billiard tables and similar enterprises, but does not include theaters and auditoriums.
 - (3) <u>Outdoor Commercial Amusement/Recreation</u>. An amusement enterprise that offers entertainment or games of skill to the

general public for a fee or charge wherein any portion of the activity takes place in the open.

- (4) <u>Public or Private Community Recreation Club as an Accessory</u> <u>Use.</u> (1) <u>Public:</u> A facility or area that is owned and/or operated by a nonprofit organization and that provides for sports, leisure, and recreation activities operated for the general public. (2) <u>Private:</u> A recreation facility operated for the exclusive use of private residents or neighborhood groups and their guests, and not the general public.
- (5) <u>Private Country Club.</u> A facility or area laid out for recreational, athletic, and social purposes, with limited membership, and the use of which is primarily restricted to members and their guests. A golf course may be included as an additional principal use. Accessory uses may include retail sales, a club house, and other recreational facilities.
- (6) <u>Golf Driving Range.</u> An area improved with trees, greens, fairways, hazards, and which may include a clubhouse, dining room, and accessory recreational uses.
- (7) <u>Temporary Fundraising Events by Non-profit</u>. An event sponsored by a recognized legal nonprofit organization, intended to attract people to a site where there may or may not be an admission charge.
- (8) <u>Gun Club with Skeet or Target Range.</u> A facility or area for the sport of shooting at targets to test accuracy in rifles, pistols, or archery practice, owned or operated by a corporation, association, or persons.
- (9) <u>Health Club or Gym.</u> A public or private facility operated to promote physical health and fitness. Activities may include exercise, physical therapy, training, and education pertaining to health and fitness. Uses or combinations of uses or facilities would typically include -- *but are not limited to* -- game courts, weight lifting and exercise equipment, aerobics, swimming pools and spas, and running or jogging tracks.
- (10) <u>Private Club, Lodge or Fraternal Organization.</u> (1) <u>Private Club.</u> Private quarters for a private organization, a principal purpose of which is the preparation and service of food and/or drink for members and their guests only and falling within the definition of and permitted by Chapter 32, *Private Club Registration Permit*, of the Texas Alcoholic Beverage Code. (2) <u>Lodge or Fraternal Organization</u>. A facility or area for a special purpose organization or for the sharing of sports, arts, literature, politics, or other similar interests, but not primarily for profit or to render a service that is customarily carried on as a business, excluding churches, synagogues, or other houses of worship or religious assembly.
- (11) <u>Private Sports Arena, Stadium, and/or Track.</u> An athletic field or stadium that is not owned or operated by a public agency such as a city or school and operated for the exclusive use of its members and their guests and not the general public
- (12) <u>Public Park or Playground.</u> A facility or area for recreational, cultural, or aesthetic use owned or operated by a public agency and available to the general public. This definition may include -- *but is not limited to* -- lawns, decorative plantings, walkways, active and passive recreation areas, playgrounds, fountains, swimming pools, pavilions, wooded areas, and water courses.

CITY OF ROCKWALL

ORDINANCE NO. <u>23-31</u>

AN ORDINANCE OF THE CITY COUNCIL OF THE CITY OF ROCKWALL, TEXAS, ADOPTING REVISIONS TO THE MASTER THOROUGHFARE PLAN CONTAINED WITHIN THE OURHOMETOWN VISION 2040 COMPREHENSIVE PLAN IN ACCORDANCE WITH THE CITY'S HOME RULE CHARTER.

WHEREAS, the *Home Rule Charter* of the City of Rockwall, Texas, states that the Comprehensive Plan will contain recommendations for the growth, development and beautification of the City and its Extraterritorial Jurisdiction (ETJ); and

WHEREAS, the City Council of the City of Rockwall has previously authorized a study to update the Comprehensive Plan, also referred to as the Master Plan; and

WHEREAS, the citizens of the City of Rockwall were involved in the development of the Comprehensive Plan through participation in committee and public meetings; and

WHEREAS, the Comprehensive Plan shall serve as a guide to all future City Council action concerning land use and development regulations and expenditures for capital improvements; and

WHEREAS, Section 213.003, Adoption or Amendment of Comprehensive Plan, of Chapter 213, *Municipal Comprehensive Plans*, of the *Texas Local Government Code* states that the adoption of, or amendment to, a Comprehensive Plan requires a hearing at which the public is given the opportunity to give testimony and present written evidence, and as required by the *Home Rule Charter* of the *City of Rockwall* a public hearing has been held on the proposed revisions to the Comprehensive Plan, and the governing body -- *in the exercise of its legislative discretion* -- has concluded that the Comprehensive Plan should be amended as follows:

NOW, THEREFORE, BE IT ORDAINED BY THE CITY COUNCIL OF THE CITY OF ROCKWALL, TEXAS:

SECTION 1. The Master Thoroughfare Plan contained within the OURHometown Vision 2040 Comprehensive Plan be amended as depicted in *Exhibit 'A'* of this ordinance; and,

SECTION 2. The Comprehensive Plan shall be used by the City Staff in planning and as a guide for future development of the City of Rockwall; and,

SECTION 3. This ordinance shall take effect immediately from and after its passage.

PASSED AND APPROVED BY THE CITY COUNCIL OF THE CITY OF ROCKWALL, TEXAS, THIS THE <u>1st</u> DAY OF <u>APRIL</u>, <u>2023</u>.

ATTEST:

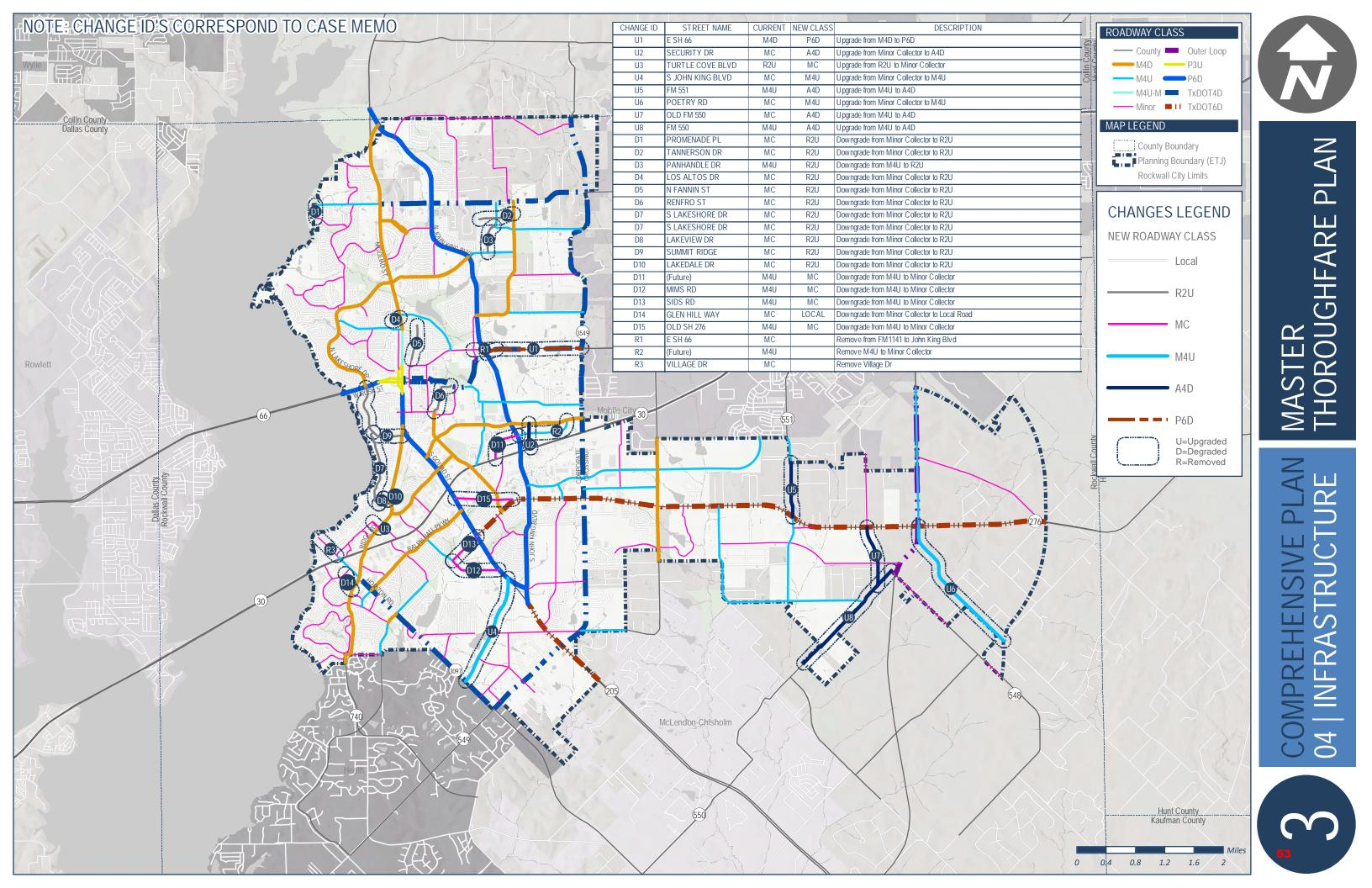
Kevin Fowler, Mayor

Kristy Teague, City Secretary

APPROVED AS TO FORM:

Frank J. Garza, City Attorney

- 1st Reading: <u>March 20, 2023</u>
- 2nd Reading: <u>April 3, 2023</u>





MEMORANDUM

TO: Mary Smith, City Manager

CC: Honorable Mayor and City Council

FROM: Ryan Miller, Director of Planning and Zoning

DATE: May 1, 2023

SUBJECT: P2023-008; CONVEYANCE PLAT FOR LOTS 1-3, BLOCK A, GEORGE MORTON ESTATE ADDITION

Attachments Case Memo Development Application Location Map Final Plat

Summary/Background Information

Consider a request by Daniel Boswell of RIV Properties on behalf of Brad Boswell of RIV Properties for the approval of a *Conveyance Plat* for Lots 1 & 2, Block A, George Morton Estates Addition being a 3.59-acre tract of land identified as Lots 1 & 2, Block 1; Lots 1, 2, 3, & 4, Block 2; Lots 1, 2, 3, & 4, Block 3; Lots 1, 2, 3, & 4, Block 5; Lots 1 & 2 and a portion of Lots 3 & 4, Block 6; Lots 2, 3, & 4, Block 7; Lots 1 & 2, Block 8; and Lots 1, 2, 3, & 4, Block 9, Moton Addition, City of Rockwall, Rockwall County, Texas, situated within the Hillside Mixed Use Subdistrict and the Horizon/Summer Lee Subdistrict of Planned Development District 32 (PD-32), generally located at the southwest corner of the intersection of Horizon Road and Summer Lee Drive, and take any action necessary.

Action Needed

The City Council is being asked to approve, approve with conditions, or deny the proposed *Conveyance Plat*.



CITY OF ROCKWALL CITY COUNCIL MEMORANDUM

PLANNING AND ZONING DEPARTMENT

385 S. GOLIAD STREET • ROCKWALL, TX 75087 PHONE: (972) 771-7745 • EMAIL: PLANNING@ROCKWALL.COM

TO:	Mayor and City Council
DATE:	May 1, 2023
APPLICANT:	Daniel Boswell; RIV Properties LLC
CASE NUMBER:	P2023-008; Conveyance Plat for Lots 1-3, Block A, George Morton Estate Addition

SUMMARY

Consider a request by Daniel Boswell of RIV Properties on behalf of Brad Boswell of RIV Properties for the approval of a <u>*Conveyance Plat*</u> for Lots 1-3, Block A, George Morton Estates Addition being a 3.59-acre tract of land identified as Lots 1 & 2, Block 1; Lots 1, 2, 3, & 4, Block 2; Lots 1, 2, 3, & 4, Block 3; Lots 1, 2, 3, & 4, Block 5; Lots 1 & 2 and a portion of Lots 3 & 4, Block 6; Lots 2, 3, & 4, Block 7; Lots 1 & 2, Block 8; and Lots 1, 2, 3, & 4, Block 9, Moton Addition, City of Rockwall, Rockwall County, Texas, situated within the Hillside Mixed Use Subdistrict and the Horizon/Summer Lee Subdistrict of Planned Development District 32 (PD-32), generally located at the southwest corner of the intersection of Horizon Road and Summer Lee Drive, and take any action necessary.

PLAT INFORMATION

- Purpose. The applicant is requesting the approval of a <u>Conveyance Plat</u> for a 3.59-acre parcel of land (*i.e. Lots 1 & 2, Block 1; Lots 1, 2, 3, & 4, Block 2; Lots 1, 2, 3, & 4, Block 3; Lots 1, 2, 3, & 4, Block 5; Lots 1 & 2 and a portion of Lots 3 & 4, Block 6; Lots 2, 3, & 4, Block 7; Lots 1 & 2, Block 8; and Lots 1, 2, 3, & 4, Block 9, Moton Addition) for the purpose of creating three (3) parcels of land (<i>i.e. Lot 1-3, Block A, George Morton Estate Addition*). Currently, the subject property is vacant and divided into 27 separate lots. The applicant is requesting the <u>Conveyance Plat</u> in order to assemble the land into three (3) lots for future development on Lots 1 & 2, and Lot 3 being an open space lot. In addition, the applicant is proposing to dedicate right-of-way for Glen Hill Way and Pinnacle Drive, and is incorporating portions of the City's excess right-of-way in exchange for these proposed dedications.
- Background. The City Council annexed the subject property into the City of Rockwall on November 7, 1960 through the adoption of Ordinance No. 60-03. Upon annexation, the subject property was zoned Agricultural (AG) District. On December 7, 1966, the subject property was platted into its current configuration as part of the George Morton Estate Addition. Based on the May 16, 1983 and December 7, 1993 *Historic Zoning Maps*, at some point between these dates portions of the subject property adjacent to Horizon Road [*FM-3097*] were rezoned to General Retail (GR) District. On June 19, 1989, portions of the subject property were also rezoned to Planned Development District 32 (PD-32) [Ordinance No. 89-20]. The PD-32 ordinance was amended four (4) times by Ordinance No. 's 89-20, 02-55, 08-11, & 10-21. On March 7, 2022, the City Council approved a PD Development Plan [Ordinance No. 22-10] for the subject property. The PD Development Plan was amended twice by Ordinance No.'s 22-36 & 23-05. On March 14, the Planning and Zoning Commission approved a Site Plan [Case No. SP2023-008] to allow the construction of a 176-unit condominium building on the subject property.
- Conformance to the Subdivision Ordinance. The surveyor has completed the majority of the technical revisions requested by staff, and this plat -- conforming to the requirements for plats as stipulated by the Chapter 38, Subdivisions, of the Municipal Code of Ordinances -- is recommended for conditional approval pending the completion of final technical modifications and submittal requirements.
- Conditional Approval. Conditional approval of this <u>Conveyance Plat</u> by the City Council shall constitute approval subject to the conditions stipulated in the Conditions of Approval section below.

CONDITIONS OF APPROVAL

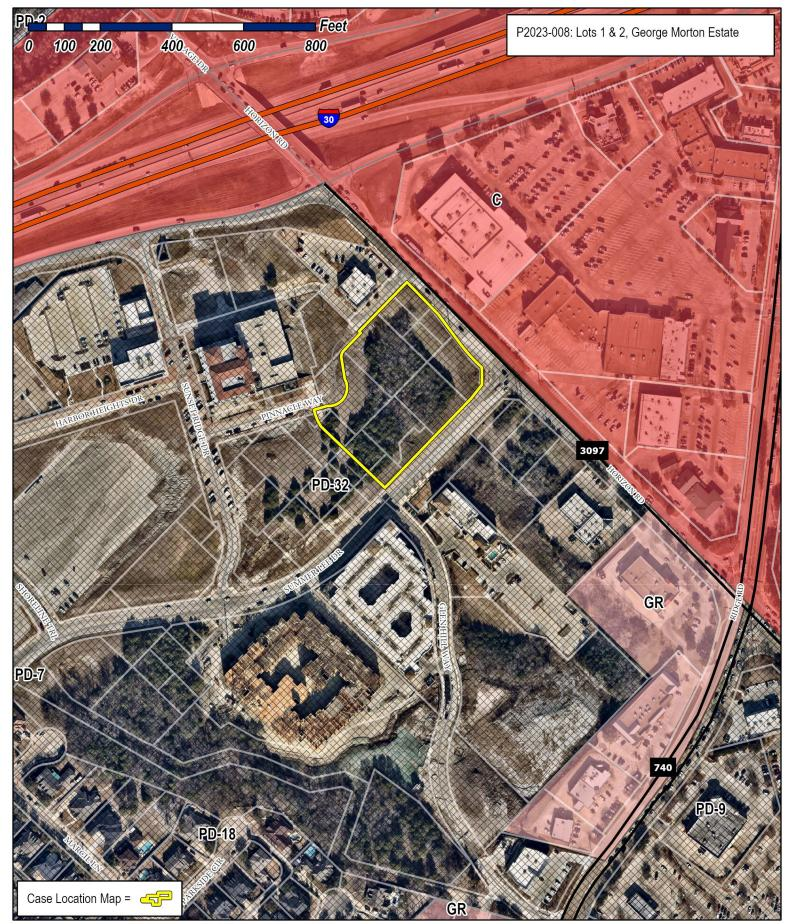
If the City Council chooses to approve the <u>Conveyance Plat</u> for Lots 1-3, Block A, George Morton Estate Addition staff would propose the following conditions of approval:

- (1) All technical comments from the Engineering, Planning and Fire Departments shall be addressed prior to the filing of this <u>Conveyance Plat</u>; and,
- (2) Any construction resulting from the approval of this <u>Conveyance Plat</u> shall conform to the requirements set forth by the Unified Development Code (UDC), the International Building Code (IBC), the Rockwall Municipal Code of Ordinances, city adopted engineering and fire codes and with all other applicable regulatory requirements administered and/or enforced by the state and federal government.

PLANNING AND ZONING COMMISSION

On April 25, 2023 Planning and Zoning Commission made a motion to approve the conveyance plat with a vote of 5-0, with Commissioner Llewellyn absent and Commissioner Womble recusing themselves.

PLATTING APPLICA MASTER PLAT (\$ PRELIMINARY PL FINAL PLAT (\$300 REPLAT (\$300.00 AMENDING OR M PLAT REINSTATE SITE PLAN APPLICA SITE PLAN (\$250. AMENDED SITE F	TION FEES: 100.00 + \$15.00 ACRE) 1 AT (\$200.00 + \$15.00 ACRE) 1 0.00 + \$20.00 ACRE) 1 + \$20.00 ACRE) 1 + \$20.00 ACRE) 1 INOR PLAT (\$150.00) IMENT REQUEST (\$100.00) IMENT REQUEST (\$100.00) IMENT REQUEST (\$100.00) ACRES: 00 + \$20.00 ACRE) 1 PLAN/ELEVATIONS/LANDSCAPING PL	NOTE CITY SIGN DIREC CITY SIGN DIREC CITY ELOPMENT REC ZONING APPLIC ZONING CHA SPECIFIC US D D DEVELOF OTHER APPLIC TREE REMO TREE REMO THEE REMO VARIANCE R VARIANCE R VARIANCE R VARIANCE R VARIANCE R VARIANCE R	NOTE: THE APPLICATION IS NOT CONSIDERED ACCEPTED BY THE CITY UNTIL THE PLANNING DIRECTOR AND CITY ENGINEER HAVE SIGNED BELOW. DIRECTOR OF PLANNING: CITY ENGINEER: CITY ENGINEER: CITY ENGINEER: MENT REQUEST [SELECT ONLY ONE BOX]: MG APPLICATION FEES: VNING CHANGE (\$200.00 + \$15.00 ACRE) ¹ 2 DEVELOPMENT PLANS (\$200.00 + \$15.00 ACRE) ¹ 2 DEVELOPMENT PLANS (\$200.00 + \$15.00 ACRE) ¹ 3 REAR APPLICATION FEES: 3 NING CHANGE (\$200.00 + \$15.00 ACRE) ¹ 3 PECIFIC USE PERMIT (\$200.00 + \$15.00 ACRE) ¹ 3 PECIFIC USE PERMIT (\$200.00 + \$15.00 ACRE) ¹ 3 PECIFIC USE PERMIT (\$200.00 + \$15.00 ACRE) ¹ 3 PECIFIC USE PERMIT (\$200.00 + \$15.00 ACRE) ¹ 3 PECIFIC USE PERMIT (\$200.00 + \$15.00 ACRE) ¹ 3 PECIFIC USE PERMIT PLANS (\$200.00 + \$16.00 ACRE) ¹ 3 REAMOVAL (\$75.00) 3 3 RIANCE REQUEST/SPECIAL EXCEPTIONS (\$100.00) ² 3 TERMINING THE FEE, PLEASE USE THE EXACT ACREAGE WHEN MULTIPLYING BY THE REAMOUNT. FOR REQUESTS ON LESS THAN ONE ACRE, ROUND UP TO ONE (1) ACRE. 000.00 FEE WILL BE ADDED TO THE APPLICATION FEE FOR ANY REQUEST THAT ES CONSTRUCTION WITHOUT OR NOT IN COMPLIANCE TO AN APPROVED BUILDING								
PROPERTY INFO	RMATION (PLEASE PRINT)	rescripton									
ADDRESS ·	19929 Moto	n alber									
SUBDIVISION	George Mon	Aon Est	tate	LOT	1,2,3,+4 1,200 T	BLOCK	2				
GENERAL LOCATION	Corner of S	Summer L	ee 4	Hori	izon i	Drive	-				
ZONING, SITE PL	AN AND PLATTING INFORM	ATION [PLEASE PRINT	ŋ								
CURRENT ZONING	PD-32	C	CURRENT USE	Linder	reloped						
PROPOSED ZONING	PD-32	PR	ROPOSED USE		minium						
ACREAGE		OTS [CURRENT]	nja		IS [PROPOSED]	Na					
REGARD TO ITS AF	P <u>LATS</u> : BY CHECKING THIS BOX YOU A IPROVAL PROCESS, AND FAILURE TO AI VIAL OF YOUR CASE.										
	NT/AGENT INFORMATION IF		E PRIMARY CON	TACT/ORIGINAL	SIGNATURES ARE F	REQUIRED]					
	RIV Rockwall	LLC	APPLICANT	-	Rockwall						
CONTACT PERSON	Brad Boswell	CONTA	ACT PERSON		1 Bosw						
	2040 Century Center Xuite 10	Bluz	ADDRESS	2040 Juite	Century	Center	Buld				
	Erving, TX, 7500	CITY,	STATE & ZIP			7506	2				
PHONE	214-493-3346		PHONE	G17-	, tv. , 504 - 22	21					
	boswelle psg-dall	as carb		dubasi	vel @pso	- dalle	se.com				
NOTARY VERIFICA BEFORE ME, THE UNDERS			marti	boure		THE UNDERS					
S ITO W	M THE OWNER FOR THE PURPOSE OF THI 	S APPLICATION, HAS BEEN F PLICATION, I AGREE THAT .IC. THE CITY IS ALSO A	PAID TO THE CITY THE CITY OF ROU AUTHORIZED AND	OF ROCKWALL O CKWALL (I.E. "CIT" PERMITTED TO	N THIS THE Y") IS AUTHORIZED / REPRODUCE ANY (OR PUBLIC INFORMA	AND PERMITTEL	DAY OF TO PROVIDE INFORMATION				
GIVEN GNDEN WIT DAND AL	OWNER'S SIGNATURE	2)		A Notal	mmission Ex May 2, 2026	1838				
NOTARY PUBLIC IN AND FO	OR THE STATE OF TEXAS	-1		MY	INIOSION EXEIPED	5-2-	2024				
DEV	ELOPMENT APPLICATION • CITOF ROO	WALL • 385 SOUTH SE	BLIAD STREET • R	ROCKWALL, TX 7.	5087 • (P] (972) 77	1-7745 5	7				

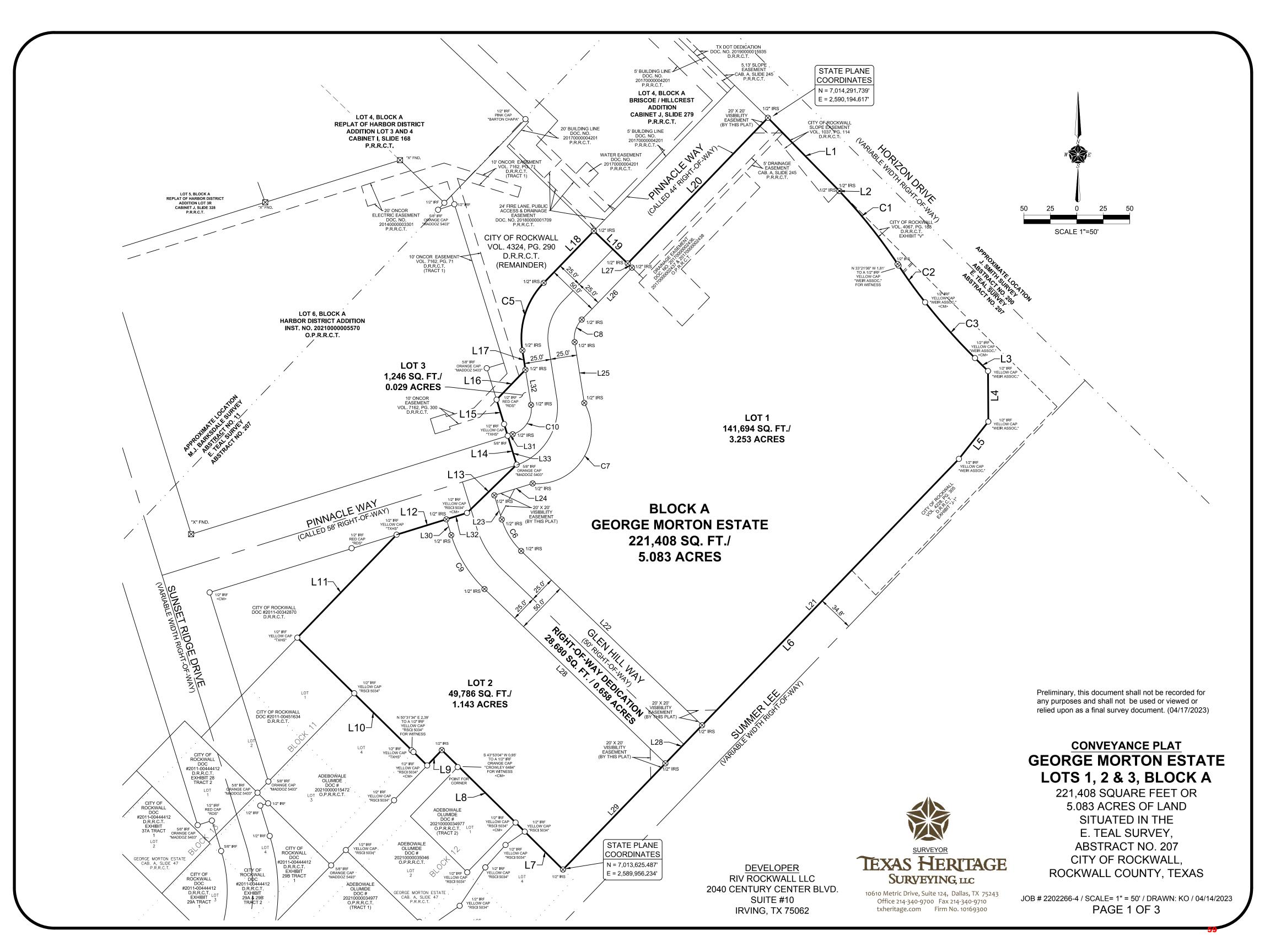




City of Rockwall Planning & Zoning Department 385 S. Goliad Street Rockwall, Texas 75087 (P): (972) 771-7745 (W): www.rockwall.com

The City of Rockwall GIS maps are continually under development and therefore subject to change without notice. While we endeavor to provide timely and accurate information, we make no guarantees. The City of Rockwall makes no warranty, express or implied, including warranties of merchantability and fitness for a particular purpose. Use of the information is the sole responsibility of the user.





OWNER'S CERTIFICATE (PUBLIC DEDICATION)

STATE OF TEXAS COUNTY OF ROCKWALL

WHEREAS, RIV ROCKWALL LLC, is the owner of a tract of land situated in the E. Teal Survey, Abstract No. 207, City of Rockwall, Rockwall County, Texas, being a portion of that tract of land described as George Morton Estate, an addition to the City of Rockwall, Rockwall County, Texas, according to the plat thereof recorded in Cabinet A, Slide 47, Plat Records, Rockwall County, Texas, same being more particularly described by metes and bounds as follows;

BEGINNING at a 1/2 inch iron rod found with vellow plastic cap stamped "TXHS" for the intersection of the east corner of Pinnacle Way (called 44' right-of-way) and the southwest right-of-way line of Horizon Road (variable width right-of-way);

THENCE along the said southwest right-of-way line of Horizon Road the following bearings and distances:

THENCE South 44 degrees 18 minutes 46 seconds East, a distance of 96.72 feet to a 1/2 inch iron rod found with yellow plastic cap stamped "TXHS" for an ell corner;

THENCE South 44 degrees 47 minutes 34 seconds West, a distance of 0.17 feet to a 1/2 inch iron rod found with yellow plastic cap stamped "TXHS" for an ell corner, same being the start of a tangent curve to the right having a radius of 489.50 feet a delta angle of 10 degrees 20 minutes 09 seconds and a chord bearing and distance of South 38 degrees 37 minutes 33 seconds East 88.18 feet;

THENCE with the curve to the right, an arc distance of 88.30 feet to a 1/2 inch iron rod set with yellow plastic cap stamped "TXHS" for the end of said curve, same being the start of a tangent curve to the left having a radius of 510.50 feet a delta angle of 05 degrees 00 minutes 25 seconds and a chord bearing and distance of South 35 degrees 45 minutes 12 seconds East 44.60 feet, from which a 1/2 inch iron rod found with vellow plastic cap stamped "WEIR ASSOC" bears North 33 degrees 21 minutes 06 seconds West 1.81 feet;

THENCE with the curve to the left, an arc distance of 44.61 feet to a 1/2 inch iron rod set with yellow plastic cap stamped "WEIR ASSOC." for the end of said curve, same being the start of a tangent curve to the right having a radius of 576.50 feet a delta angle of 07 degrees 02 minutes 15 seconds and a chord bearing and distance of South 41 degrees 46 minutes 32 seconds East 70.77 feet;

THENCE with the curve to the right, an arc distance of 70.81 feet to a 1/2 inch iron rod set with yellow plastic cap stamped "WEIR ASSOC." for the end of said curve;

THENCE South 45 degrees 02 minutes 23 seconds East, a distance of 17.32 feet to a 1/2 inch iron rod set with yellow plastic cap stamped "WEIR ASSOC." for the north corner of a clip corner at the intersection of the present northwest right-of-way line of Summer Lee Drive (variable width right-of-way) and said southwest right-of-way line of Horizon Road;

THENCE South 00 degrees 21 minutes 42 seconds East, along the clip corner transition from said Horizon Road to Summer Lee Drive, a distance of 47.83 feet to a 1/2 inch iron rod set with yellow plastic cap stamped "WEIR ASSOC." for an angle point;

THENCE along the said present northwest right-of-way line of Summer Lee Drive the following bearings and distances;

THENCE South 38 degrees 15 minutes 42 seconds West, a distance of 44.82 feet to a 1/2 inch iron rod set with yellow plastic cap stamped "WEIR ASSOC. for an angle point"

THENCE South 43 degrees 56 minutes 20 seconds West, a distance of 539.17 feet to a 1/2 inch iron rod set with yellow plastic cap stamped "TXHS" ell corner;

THENCE North 45 degrees 10 minutes 59 seconds West, with said present northwest right-of-way line of Summer Lee Drive, passing at a distance of 50.90 feet a 1/2 inch iron rod found with yellow plastic cap stamped "RSCI 5034" for the southeast corner of that tract of land described as Tract 2 in Special Warranty Deed to Olumide Adebowale as recorded in Document No. 2021-0000035046, Official Public Records, Rockwall County, Texas and continuing for a total distance of 63.07 feet to a 1/2 inch iron rod found with yellow plastic cap stamped "RSCI 5034" for the east corner of that tract of land described as Tract 2 in Special Warranty Deed to Olumide Adebowale as recorded in Document No. 2021-0000034977, Official Public Records, Rockwall County, Texas;

THENCE North 45 degrees 30 minutes 04 seconds West, along the northeast line of said Olumide Adebowale tracts, a distance of 97.78 feet to a 1/2 inch iron rod set with yellow plastic cap stamped "TXHS" for an ell corner;

THENCE South 43 degrees 34 minutes 18 seconds West, along the northwest line of said Adebowale 2021-0000035046 tract, a distance of 20.05 feet to a 1/2 inch iron rod found with vellow plastic cap stamped "RSCI 5034" for the east corner of that tract of land described in General Warranty Deed to Olumide Adebowale as recorded in Document No. 2021-0000015472, Official Public Records, Rockwall County, Texas;

THENCE North 45 Degrees 27 minutes 27 seconds West, along the northeast line of said Adebowale 2021-0000015472 tract, passing at a distance of 96.96 feet the north corner of said Adebowale 2021-0000015472 tract, same being the east corner of that tract of land described in General Warranty Deed to City of Rockwall as recorded in Document No. 2011-0000451634, Official Public Records, Rockwall County, Texas, and continuing for a total distance of 172.17 feet to a 1/2 inch iron rod found with vellow plastic cap stamped "TXHS" in the southeast line of that tract of land described in General Warranty Deed to RIV Rockwall LLC as recorded in Document No. 2011-0000342870, Official Public Records, Rockwall County, Texas;

THENCE North 43 degrees 56 minutes 50 seconds East, along the southeast line of RIV ROCKWALL LLC tract 2011-0000342870, a distance of 135.24 feet to a 1/2 inch iron rod found with yellow plastic cap stamped "TXHS" in the southeast right-of-way line of Pinnacle Way (called 58' right-of-way);

THENCE North 72 degrees 48 minutes 50 seconds East, along the said southeast right-of-way line of Pinnacle Way, a distance of 69.59 feet to a 1/2 inch iron rod found with yellow plastic cap stamped "RSCI 5034";

THENCE North 45 degrees 47 minutes 44 seconds East, traversing said Pinnacle Way, a distance of 65.45 feet to a 5/8 inch iron rod found with orange plastic cap stamped "MADDOX 5403" for an angle corner;

LINE # LENGTH DIRECTION LINE # LENGTH DIRECTION LINE # LENGTH DIRECTION L1 96.72' S44°18'46"E L11 135.24' N43°56'50"E L22 237.45' S46°03'40"E L2 0.17' S44°47'34"W L12 69.59' N72°48'50"E L23 23.92' S17'11'10"E L3 17.32' S45'02'23"E L13 65.45' N45°47'44"E L24 37.91' S72°48'50"W L4 47.83' S0°2'1'42"E L14 40.12' N17°11'07"W L25 58.21' S8°59'31"E L5 44.82' S38°15'42"W L15 24.13' N17'03'53"W L26 68.31' S43°59'4"W L6 539.17' S43°56'20"W L16 39.31' N43°53'04"E L27 5.63' N46°06'56"W L7 63.07' N45°10'59"W L17 18.52' N8°59'31"W L28 237.45' N46°03'40"W L8 97.78' N45°30'4"W L18 68.22'	BOUNDARY LINE TABLE BOUND					NE TABLE	Ξ	IN	SIDE LIN	E TABLE			
L2 0.17' S44*4734"W L12 69.59' N72*48'50"E L23 23.92' S17*11'10"E L3 17.32' S45*02'23"E L13 65.45' N45*47'44"E L24 37.91' S72*48'50"W L4 47.83' S0°21'42"E L14 40.12' N17*11'07"W L25 58.21' S8*59'31"E L5 44.82' S38*1542"W L15 24.13' N17*03'53"W L26 68.31' S43*59'44"W L6 539.17' S43*56'20"W L16 39.31' N43*53'04"E L27 5.63' N46*06'56"W L7 63.07' N45*30'04"W L18 68.22' N43*59'44"E L30 15.66' N17*11'10"W L9 20.05' S43*34'18"W L19 44.37' S46*06'56"E L31 4.92' N72*48'50"E L10 172.17' N45*27'27"W L20 191.14' N43*53'04"E L32 33.63' S8*59'29"E CURVE # LENGTH RADIUS DELTA CHORD	LINE #	LENGTH	DIRECTION	LINE #	LENGTH	DIRECTIC	N	LINE #	LENGTH	DIRECT	ION		
L3 17.32' S45°02'23"E L13 65.45' N45°47'44"E L24 37.91' S72°48'50"W L4 47.83' S0°21'42"E L14 40.12' N17°11'07"W L25 58.21' S8°59'31"E L5 44.82' S38°15'42"W L15 24.13' N17°03'53"W L26 68.31' S43°59'4"W L6 539.17' S43°56'20"W L16 39.31' N43°53'04"E L27 5.63' N46°06'56"W L7 63.07' N45°10'59"W L17 18.52' N8°59'31"W L28 237.45' N46°03'40"W L8 97.78' N45°30'04"W L18 68.22' N43°59'44"E L30 15.66' N17°11'10"W L9 20.05' S43°34'18"W L19 44.37' S46°06'56"E L31 4.92' N72°48'50"E L10 172.17' N45°27'27'W L20 191.14' N43°530'4"E L32 33.63' S8°59'29'E CURVE # LENGTH RADIUS DELTA CHORD CURVE # LENGTH RADIUS DELTA CHORD C1 </td <td>L1</td> <td>96.72'</td> <td>S44°18'46"E</td> <td>E L11</td> <td>135<u>.</u>24'</td> <td>N43°56'50</td> <td>"E</td> <td>L22</td> <td>237.45'</td> <td>S46°03'4</td> <td>40"E</td> <td></td> <td></td>	L1	96.72'	S44°18'46"E	E L11	135 <u>.</u> 24'	N43°56'50	"E	L22	237.45'	S46°03'4	40"E		
L4 47.83' S0°21'42"E L14 40.12' N17°11'07"W L25 58.21' S8°59'31"E L5 44.82' S38°15'42"W L15 24.13' N17°03'53"W L26 68.31' S43°59'44"W L6 539.17' S43°56'20"W L16 39.31' N43°53'04"E L27 5.63' N46°06'56"W L7 63.07' N45°10'59"W L17 18.52' N8°59'31"W L28 237.45' N46°03'40"W L8 97.78' N45°30'04"W L18 68.22' N43°59'44"E L30 15.66' N17'11'10"W L9 20.05' S43°34'18"W L19 44.37' S46°06'56"E L31 4.92' N72°48'50"E L10 172.17' N45°27'27"W L20 191.14' N43°53'04"E L32 33.63' S8°59'29"E INSIDE CURVE TABLE CURVE # LENGTH RADIUS DELTA CHORD CURVE # LENGTH RADIUS DELTA CHORD CURVE # LENGTH RADIUS DELTA CHORD </td <td>L2</td> <td>0.17'</td> <td>S44°47'34"V</td> <td>/ L12</td> <td>69.59'</td> <td>N72°48'50</td> <td>"E</td> <td>L23</td> <td>23.92'</td> <td>S17°11'</td> <td>10"E</td> <td></td> <td></td>	L2	0.17'	S44°47'34"V	/ L12	69.59'	N72°48'50	"E	L23	23.92'	S17°11'	10"E		
L5 44.82' S38°15'42"W L15 24.13' N17°03'53"W L26 68.31' S43°59'44"W L6 539.17' S43°56'20"W L16 39.31' N43°53'04"E L27 5.63' N46°06'56"W L7 63.07' N45°10'59"W L17 18.52' N8°59'31"W L28 237.45' N46°06'56"W L8 97.78' N45°30'04"W L18 68.22' N43°59'44"E L30 15.66' N17°11'10"W L9 20.05' S43°34'18"W L19 44.37' S46°06'56"E L31 4.92' N72°48'50"E L10 172.17' N45°27'27"W L20 191.14' N43°53'04"E L32 33.63' S8°59'2"E CURVE # LENGTH RADIUS DELTA CHORD CURVE # LENGTH RADIUS DELTA CHORD C1 88.30' 489.50' 10°20'09" S38° 37' 33"E 88.18' C7 111.15' 51.00' 124°52'19" S32° 39' 00"W 90.42' C2 44.61' 510.50' 5°0'25" S35° 45' 12"E 44.60' C68 23.12' 25.00'	L3	17.32'	S45°02'23"E	E L13	65.45'	N45°47'44	"E	L24	37.91'	S72°48'5	50"W		
L6 539.17' S43°56'20"W L16 39.31' N43°53'04"E L27 5.63' N46°06'56"W L7 63.07' N45°10'59"W L17 18.52' N8°59'31"W L28 237.45' N46°03'40"W L8 97.78' N45°30'04"W L18 68.22' N43°59'44"E L30 15.66' N17°11'10"W L9 20.05' S43°34'18"W L19 44.37' S46°06'56"E L31 4.92' N72°48'50"E L10 172.17' N45°27'27"W L20 191.14' N43°53'04"E L32 33.63' S8°59'29"E INSIDE CUVE TABLE CURVE # LENGTH RADIUS DELTA CHORD CURVE # LENGTH RADIUS DELTA CHORD C1 88.30' 489.50' 10°20'09" S38° 37' 33"E 88.18' C7 111.15' 51.00' 124°52'19" S32° 39'0"W 90.42' C2 44.61' 510.50' 5°0'25" S35° 45' 12"E 44.60' C8 23.12' 25.00' 5	L4	47.83'	S0°21'42"E	L14	40.12'	N17°11'07	"W	L25	58.21'	S8°59'3	1"E		
L7 63.07' N45°10'59"W L17 18.52' N8°59'31"W L28 237.45' N46°03'40"W L8 97.78' N45°30'04"W L18 68.22' N43°59'44"E L30 15.66' N17°11'10"W L9 20.05' S43°34'18"W L19 44.37' S46°06'56"E L31 4.92' N72°48'50"E L10 172.17' N45°27'27"W L20 191.14' N43°53'04"E L32 33.63' S8°59'29"E CURVE # LENGTH RADIUS DELTA CHORD CURVE # LENGTH RADIUS DELTA CHORD C1 88.30' 489.50' 10°20'09" S38° 37' 33"E 88.18' C7 111.15' 51.00' 124°52'19" S32° 39'00"W 90.42' C2 44.61' 510.50' 5°00'25" S35° 45' 12"E 44.60' C8 23.12' 25.00' 52°59'15" S17° 30'06"W 22.31' C3 70.81' 576.50' 7°02'15" S41° 46' 32"E 70.77' C9 60.48' 120.00' 28°52'29" N31° 37' 25"W 59.44' C5 69.36' 75.00' 52°59'15"	L5	44.82'	S38°15'42"V	/ L15	24.13'	N17°03'53'	"W	L26	68.31'	S43°59'4	4"W		
L8 97.78' N45°30'04"W L18 68.22' N43°59'44"E L30 15.66' N17°11'10"W L9 20.05' S43°34'18"W L19 44.37' S46°06'56"E L31 4.92' N72°48'50"E L10 172.17' N45°27'27"W L20 191.14' N43°53'04"E L32 33.63' S8°59'29"E INSIDE CURVE TABLE CURVE # LENGTH RADIUS DELTA CHORD CURVE # LENGTH RADIUS DELTA CHORD C1 88.30' 489.50' 10°20'09" S38° 37' 33"E 88.18' C7 111.15' 51.00' 124°52'19" S32° 39' 00"W 90.42' C2 44.61' 510.50' 5°00'25" S35° 45' 12"E 44.60' C8 23.12' 25.00' 52°59'15" S17° 30' 06"W 22.31' C3 70.81' 576.50' 7°02'15" S41° 46' 32"E 70.77' C9 60.48' 120.00' 28°52'29" N31° 37' 25"W 59.84' C5 69.36' 75.00' 52°59'15" N17° 30' 06"	L6	539.17'	S43°56'20"V	/ L16	39.31'	N43°53'04	"E	L27	5.63'	N46°06'5	56"W		
L9 20.05' S43°34'18"W L19 44.37' S46°06'56"E L31 4.92' N72°48'50"E L10 172.17' N45°27'27"W L20 191.14' N43°53'04"E L32 33.63' S8°59'29"E INSIDE CURVE TABLE CURVE # LENGTH RADIUS DELTA CHORD CURVE # LENGTH RADIUS DELTA CHORD C1 88.30' 489.50' 10°20'09" S38° 37' 33"E 88.18' C7 111.15' 51.00' 124°52'19" S32° 39' 00"W 90.42' C2 44.61' 510.50' 5°00'25" S35° 45' 12"E 44.60' C8 23.12' 25.00' 52°59'15" S17° 30' 06"W 22.31' C3 70.81' 576.50' 7°02'15" S41° 46' 32"E 70.77' C9 60.48' 120.00' 28°52'29" N31° 37' 25"W 59.84' C5 69.36' 75.00' 52°59'15" N17° 30' 06"E 66.92' C10 35.69' 25.00' 81°48'21" S31° 54' 39"W 32.74'	L7	63.07'	N45°10'59"V	/ L17	18.52'	N8°59'31"	W	L28	237.45'	N46°03'4	10"W		
L10 172.17' N45°27'27"W L20 191.14' N43°53'04"E L32 33.63' S8°59'29"E INSIDE CURVE TABLE CURVE # LENGTH RADIUS DELTA CHORD CURVE # LENGTH RADIUS DELTA CHORD CURVE # LENGTH RADIUS DELTA CHORD C1 88.30' 489.50' 10°20'09" S38° 37' 33"E 88.18' C7 111.15' 51.00' 124°52'19" S32° 39' 00"W 90.42' C2 44.61' 510.50' 5°00'25" S35° 45' 12"E 44.60' C8 23.12' 25.00' 52°59'15" S17° 30' 06"W 22.31' C3 70.81' 576.50' 7°02'15" S41° 46' 32"E 70.77' C9 60.48' 120.00' 28°52'29" N31° 37' 25"W 59.84' C5 69.36' 75.00' 52°59'15" N17° 30' 06"E 66.92' C10 35.69' 25.00' 81°48'21" S31° 54' 39"W 32.74'	L8	97.78'	N45°30'04"V	/ L18	68.22'	N43°59'44	"Е	L30	15.66'	N17°11'1	0"W		
BOUNDARY CURVE TABLE INSIDE CURVE TABLE CURVE # LENGTH RADIUS DELTA CHORD CURVE # LENGTH RADIUS DELTA CHORD C1 88.30' 489.50' 10°20'09" S38° 37' 33"E 88.18' C7 111.15' 51.00' 124°52'19" S32° 39' 00"W 90.42' C2 44.61' 510.50' 5°00'25" S35° 45' 12"E 44.60' C8 23.12' 25.00' 52°59'15" S17° 30' 06"W 22.31' C3 70.81' 576.50' 7°02'15" S41° 46' 32"E 70.77' C9 60.48' 120.00' 28°52'29" N31° 37' 25"W 59.84' C5 69.36' 75.00' 52°59'15" N17° 30' 06"E 66.92' C10 35.69' 25.00' 81°48'21" S31° 54' 39"W 32.74'	L9	20.05'	S43°34'18"V	/ L19	44.37'	S46°06'56	"Е	L31	4.92'	N72°48'	50"E		
CURVE # LENGTH RADIUS DELTA CHORD CURVE # LENGTH RADIUS DELTA CHORD C1 88.30' 489.50' 10°20'09" S38° 37' 33"E 88.18' C7 111.15' 51.00' 124°52'19" S32° 39' 00"W 90.42' C2 44.61' 510.50' 5°00'25" S35° 45' 12"E 44.60' C8 23.12' 25.00' 52°59'15" S17° 30' 06"W 22.31' C3 70.81' 576.50' 7°02'15" S41° 46' 32"E 70.77' C9 60.48' 120.00' 28°52'29" N31° 37' 25"W 59.84' C5 69.36' 75.00' 52°59'15" N17° 30' 06"E 66.92' C10 35.69' 25.00' 81°48'21" S31° 54' 39"W 32.74'	L10	172.17'	N45°27'27"V	/ L20	191.14'	N43°53'04	"Е	L32	33.63'	S8°59'29"E			
C1 88.30' 489.50' 10°20'09" S38° 37' 33"E 88.18' C7 111.15' 51.00' 124°52'19" S32° 39' 00"W 90.42' C2 44.61' 510.50' 5°00'25" S35° 45' 12"E 44.60' C8 23.12' 25.00' 52°59'15" S17° 30' 06"W 22.31' C3 70.81' 576.50' 7°02'15" S41° 46' 32"E 70.77' C9 60.48' 120.00' 28°52'29" N31° 37' 25"W 59.84' C5 69.36' 75.00' 52°59'15" N17° 30' 06"E 66.92' C10 35.69' 25.00' 81°48'21" S31° 54' 39"W 32.74'		BC	OUNDARY (CURVE TA	BLE				IN	ISIDE CU	RVE	TABL	E
C2 44.61' 510.50' 5°00'25" S35° 45' 12"E 44.60' C8 23.12' 25.00' 52°59'15" S17° 30' 06"W 22.31' C3 70.81' 576.50' 7°02'15" S41° 46' 32"E 70.77' C9 60.48' 120.00' 28°52'29" N31° 37' 25"W 59.84' C5 69.36' 75.00' 52°59'15" N17° 30' 06"E 66.92' C10 35.69' 25.00' 81°48'21" S31° 54' 39"W 32.74'	CURVE	# LENGT	H RADIUS	DELTA	СН	ORD	сυ	JRVE #	LENGTH	RADIUS	DE	LTA	CHORD
C3 70.81' 576.50' 7°02'15" S41° 46' 32"E 70.77' C9 60.48' 120.00' 28°52'29" N31° 37' 25"W 59.84' C5 69.36' 75.00' 52°59'15" N17° 30' 06"E 66.92' C10 35.69' 25.00' 81°48'21" S31° 54' 39"W 32.74'	C1	88.30	489.50'	10°20'09"	S38° 37' 3	33"E 88.18'		C7	111.15'	51.00'	124°:	52'19"	S32° 39' 00"W 90.42'
C5 69.36' 75.00' 52°59'15" N17° 30' 06"E 66.92' C10 35.69' 25.00' 81°48'21" S31° 54' 39"W 32.74'	C2	44 <u>.</u> 61	510.50'	5°00'25"	S35° 45' 1	12"E 44.60'		C8	23.12'	25.00'	52°5	59'15"	S17° 30' 06"W 22.31'
	C3	70.81	576.50'	7°02'15"	S41° 46' 3	32"E 70.77'		C9	60.48'	120.00'	28°5	52'29"	N31° 37' 25"W 59.84'
C6 35.28' 70.00' 28°52'29" S31° 37' 25"E 34.91'	C5	69.36	75.00'	52°59'15"	N17° 30' (06"E 66.92'		C10	35.69'	25.00'	81°4	8'21"	S31° 54' 39"W 32.74'
	C6	35.28	70.00'	28°52'29"	S31° 37' 2	25"E 34.91'							

THENCE North 17 degrees 11 minutes 07 seconds West, along the northeast end of said Pinnacle way, passing a 5/8 inch iron rod found at a distance of 28.53 feet for the northeast corner of said Pinnacle Way, same being the east corner of Lot 6, Block A, Harbor District Addition, an addition to the City of Rockwall, Rockwall County, Texas, according to the plat thereof recorded in Document No. 20210000005570, Plat Records, Rockwall County, Texas, and continuing along the south northeast line of said Lot 6, Block A for a total distance of 40.12 feet to a 1/2 inch iron rod found for the south corner of the remainder of that tract of land described in General Warranty Deed to City of Rockwall recorded in Volume 4324, Page 290, Deed Records, Rockwall, County, Texas;

THENCE North 17 degrees 03 minutes 53 seconds West, continuing along the south northeast line of said Lot 6, Block A, a distance of 24.13 feet to a 1/2 inch iron rod found with red plastic cap stamped "RDS":

THENCE North 43 degrees 53 minutes 04 seconds East, along the southeast line of said City of Rockwall remainder tract, a distance of 39.31 feet to a 1/2 inch iron rod set with yellow plastic cap stamped "TXHS" for an angle point;

THENCE North 08 degrees 59 minutes 31 seconds West, traversing said City of Rockwall remainder tract, a distance of 18.52 feet to a 1/2 inch iron rod set with yellow plastic cap stamped "TXHS" for the start of a tangent curve to the right having a radius of 75.00 feet a delta angle of 52 degrees 59 minutes 15 seconds and a chord bearing and distance of North 17 degrees 30 minutes 06 seconds East 66.92 feet;

THENCE along said curve to the right, continuing to traverse said City of Rockwall remainder tract, an arc distance of 69.36 feet to a 1/2 inch iron rod set with yellow plastic cap stamped "TXHS" for the end of said curve;

THENCE North 43 degrees 59 minutes 44 seconds East. continuing to traverse said City of Rockwall remainder tract, a distance of 68.22 feet to a 1/2 inch iron rod set with yellow plastic cap stamped "TXHS" for the south corner of Lot 4, Block A, Briscoe / Hillcrest Addition, an addition to the City of Rockwall, Rockwall County, Texas, according to the plat thereof recorded in Cabinet J, Slide 279, Plat Records, Rockwall County, Texas;

THENCE South 46 degrees 00 minutes 16 seconds East along the northeast line of said City of Rockwall remainder tract, along the southwest end of Pinnacle Way, a distance of 44.37 feet to a 1/2 inch iron rod set with vellow plastic cap stamped "TXHS" for the south corner of said Pinnacle Way at the northwest line of the northwest 20' easement of the George Morton Estate plat;

THENCE North 43 degrees 53 minutes 04 seconds East, along the southeast line of said Pinnacle Way, a distance of 191.23 feet to the POINT OF BEGINNING and containing 221,408 square feet of 5.083 acres of land more or less.

CONVEYANCE PLAT GEORGE MORTON ESTATE LOTS 1, 2 & 3, BLOCK A

221,408 SQUARE FEET OR 5.083 ACRES OF LAND SITUATED IN THE E. TEAL SURVEY, ABSTRACT NO. 207 CITY OF ROCKWALL. **ROCKWALL COUNTY, TEXAS**

DEVELOPER **RIV ROCKWALL LLC** 2040 CENTURY CENTER BLVD. SUITE #10 **IRVING**, **TX** 75062



Office 214-340-9700 Fax 214-340-9710 txheritage.com Firm No. 10169300 JOB # 2202266-4 / SCALE= 1" = 50' / DRAWN: KO / 04/14/2023 PAGE 2 OF 3

OWNER'S DEDICATION

NOW, THEREFORE, KNOW ALL MEN BY THESE PRESENTS:

STATE OF TEXAS

COUNTY OF ROCKWALL

THAT THE CITY OF ROCKWALL, acting herein by and through it's duly authorized officers, do hereby adopt this plat designating the herein above described property as GEORGE MORTON ESTATE, LOTS 1, 2 & 3, BLOCK A, an addition to the City of Rockwall, Rockwall County, Texas, and do hereby dedicate to the public use forever the streets and alleys shown thereon, and does hereby reserve the easement strips shown on this plat for the mutual use and accommodations of all public utilities desiring to or using same. Any public utility shall have the right to remove and keep removed all or part of any building, fence, trees, shrubs or other growths or improvements which in any way endangers or interferes with the construction, reconstruction, inspecting, patrolling, maintaining and adding to or removing all or part of its respective system without the necessity at any time procuring permission of anyone.

I (we) the undersigned owner(s) of the land shown on this plat, and designated herein as the [SUBDIVISION NAME] subdivision to the City of Rockwall, Texas, and whose name is subscribed hereto, hereby dedicate to the use of the public forever all streets, alleys, parks, water courses, drains, easements and public places thereon shown on the purpose and consideration therein expressed. I (we) further certify that all other parties who have a mortgage or lien interest in the [SUBDIVISION NAME] subdivision have been notified and signed this plat. I (we) understand and do hereby reserve the easement strips shown on this plat for the purposes stated and for the mutual use and acommodation of all utilities desiring to use or using same. I (we) also understand the following;

1. No buildings shall be constructed or placed upon, over, or across the utility easements as described herein.

2. Any public utility shall have the right to remove and keep removed all or part of any buildings, fences, trees, shrubs, or other growths or improvements which in any way endanger or interfere with construction, maintenance or efficiency of their respective system on any of these easement strips; and any public utility shall at all times have the right of ingress or egress to, from and upon the said easement strips for purpose of construction, reconstruction, inspecting, patrolling, maintaining, and either adding to or removing all or part of their respective system without the necessity of, at any time, procuring the permission of anyone.

3. The City of Rockwall will not be responsible for any claims of any nature resulting from or occasioned by the establishment of grade of streets in the subdivision.

4. The developer and subdivision engineer shall bear total responsibility for storm drain improvements.

5. The developer shall be responsible for the necessary facilities to provide drainage patterns and drainage controls such that properties within the drainage area are not adversely affected by storm drainage from the development.

6. No house dwelling unit, or other structure shall be constructed on any lot in this addition by the owner or any other person until the developer and/or owner has complied with all requirements of the Subdivision Regulations of the City of Rockwall regarding improvements with respect to the entire block on the street or streets on which property abuts, including the actual installation of streets with the required base and paving, curb and gutter, water and sewer, drainage structures, storm structures, storm sewers, and alleys, all according to the specifications of the City of Rockwall; or

Until an escrow deposit, sufficient to pay for the cost of such improvements, as determined by the city's engineer and/or city administrator, computed on a private commercial rate basis, has been made with the city secretary, accompanied by an agreement signed by the developer and/or owner, authorizing the city to make such improvements at prevailing private commercial rates, or have the same made by a contractor and pay for the same out of the escrow deposit, should the developer and/or owner fail or refuse to install the required improvements within the time stated in such written agreement, but in no case shall the City be obligated to make such improvements itself. Such deposit may be used by the owner and/or developer as progress payments as the work progresses in making such improvements by making certified requisitions to the city secretary, supported by evidence of work done; or

Until the developer and/or owner files a corporate surety bond with the city secretary in a sum equal to the cost of such improvements for the designated area, guaranteeing the installation thereof within the time stated in the bond, which time shall be fixed by the city council of the City of Rockwall.

I (we) further acknowledge that the dedications and/or exaction's made herein are proportional to the impact of the Subdivision upon the public

services required in order that the development will comport with the present and future growth needs of the City; I (we), my (our) successors and assigns hereby waive any claim, damage, or cause of action that I (we) may have as a result of the dedication of exactions made herein.

Property Owner Signature

STATE OF TEXAS

COUNTY OF ROCKWALL

Before me, the undersigned authority, on this day personally appeared xxxxx, known to me to be the person whose name is subscribed to the foregoing instrument, and acknowledged to me that he executed the same for the purpose and consideration therein stated.

Given upon my hand and seal of office this _____ day of , 2023.

SURVEYOR'S CERTIFICATE

NOW, THEREFORE KNOW ALL MEN BY THESE PRESENTS:

I, Gary E. Johnson, a Registered Professional Land Surveyor R.P.L.S. 5299, do hereby certify that this plat was prepared from an actual survey made on the ground and that the monuments shown hereon were found or placed with 1/2" iron roads with yellow plastic caps stamped "TXHS" under my direction and supervision.

Dated this the _____ day of ____ _, 2023. Preliminary, this document shall not be recorded for any purposes and shall not be used or viewed or relied upon as a final survey document. (04/17/2023) Gary E. Johnson

Texas Registered Professional Land Surveyor No. 5299

STATE OF TEXAS

COUNTY OF DALLAS

Before me, the undersigned authority, on this day personally appeared GARY E JOHNSON, known to me to be the person whose name is subscribed to the foregoing instrument, and acknowledged to me that he executed the same for the purpose and consideration therein stated.

Given upon my hand and seal of office this _____ day of _____ , 2023.

CITY SIGNATURE BLOCK

PLANNING AND ZONING COMMISSION DATE

APPROVED

I HEREBY CERTIFY THAT THE ABOVE AND FOREGOING PLAT OF AN ADDITION TO THE CITY OF ROCKWALL, TEXAS, WAS APPROVED BY THE CITY COUNCIL OF THE CITY OF ROCKWALL ON THE DAY OF , 2023.

THIS APPROVAL SHALL BE INVALID UNLESS THE APPROVED PLAT FOR SUCH ADDITION IS RECORDED IN THE OFFICE OF THE COUNTY CLERK OF ROCKWALL, COUNTY, TEXAS, WITHIN ONE HUNDRED EIGHTY (180) DAYS FROM SAID DATE OF FINAL APPROVAL.

WITNESS OUR HANDS, THIS _____ day of _____ , 2023.

CITY SECRETARY MAYOR, CITY OF ROCKWALL

CITY ENGINEER

CONVEYANCE PLAT **GEORGE MORTON ESTATE** LOTS 1, 2 & 3, BLOCK A

221,408 SQUARE FEET OR 5.083 ACRES OF LAND SITUATED IN THE E. TEAL SURVEY, ABSTRACT NO. 207 CITY OF ROCKWALL. **ROCKWALL COUNTY, TEXAS**

DEVELOPER **RIV ROCKWALL LLC** 2040 CENTURY CENTER BLVD. SUITE #10 **IRVING**, **TX 75062**

SURVEYING LLC 10610 Metric Drive, Suite 124, Dallas, TX 75243 Office 214-340-9700 Fax 214-340-9710 txheritage.com Firm No. 10169300

SURVEYOR

TEXAS HERITAGE

JOB # 2202266-4 / SCALE= 1" = 50' / DRAWN: KO / 04/14/2023 PAGE 3 OF 3



MEMORANDUM

TO: Mary Smith, City Manager

CC: Honorable Mayor and City Council

FROM: Ryan Miller, Director of Planning and Zoning

DATE: May 1, 2023

SUBJECT: P2023-009; FINAL PLAT FOR LOTS 1 & 2, BLOCK A, CAMBRIDGE ESTATES ADDITION

Attachments Case Memo Development Application Location Map Final Plat Closure Report

Summary/Background Information

Consider a request by Bob Pruett of Urban Structure on behalf of Garrett Poindexter of Cambridge Properties, LLC for the approval of a *Final Plat* for Lots 1 & 2, Block A, Cambridge Estates Addition being a 6.247-acre tract of land identified as Tract 3 of the J. M. Allen Survey, Abstract No. 2, City of Rockwall, Rockwall County, Texas, zoned Planned Development District 10 (PD-10) for Commercial (C) District land uses, situated within the SH-205 By-Pass Overlay (SH-205 BY-OV) District and the SH-276 Overlay (SH-276 OV) District, situated at the southeast corner of the intersection of John King Boulevard and Discovery Boulevard, and take any action necessary.

Action Needed

The City Council is being asked to approve, approve with conditions, or deny the proposed *Final Plat*.



CITY OF ROCKWALL CITY COUNCIL MEMORANDUM

PLANNING AND ZONING DEPARTMENT 385 S. GOLIAD STREET • ROCKWALL, TX 75087 PHONE: (972) 771-7745 • EMAIL: PLANNING@ROCKWALL.COM

TO:	Mayor and City Council
DATE:	May 1, 2023
APPLICANT:	Bob Pruett; Urban Structure
CASE NUMBER:	P2023-009; Final Plat for Lots 1 & 2, Block A, Cambridge Estates

SUMMARY

Consider a request by Bob Pruett of Urban Structure on behalf of Garrett Poindexter of Cambridge Properties, LLC for the approval of a *Final Plat* for Lots 1 & 2, Block A, Cambridge Estates Addition being a 6.247-acre tract of land identified as Tract 3 of the J. M. Allen Survey, Abstract No. 2, City of Rockwall, Rockwall County, Texas, zoned Planned Development District 10 (PD-10) for Commercial (C) District land uses, situated within the SH-205 By-Pass Overlay (SH-205 BY-OV) District and the SH-276 Overlay (SH-276 OV) District, situated at the southeast corner of the intersection of John King Boulevard and Discovery Boulevard, and take any action necessary.

PLAT INFORMATION

- Purpose. The applicant is requesting the approval of a <u>Final Plat</u> for a 6.247-acre tract of land (*i.e. Tract 3 of the J. M. Allen Survey, Abstract No. 2*) for the purpose of creating (2) parcels of land (*i.e. Lot 1 & 2, Block A, Cambridge Estates Addition*) and establishing access, fire lane, and utility easements necessary to develop a *Mini-Warehouse Facility*.
- Background. On September 16, 1974, the subject property was annexed by Ordinance No. 74-26 [Case No. A1974-006]. At the time of annexation, the subject property was zoned Agricultural (AG) District; however, on November 4, 1974 the subject property was rezoned to Planned Development District 10 (PD-10) [Ordinance No. 74-32] for Multi-Family land uses. On April 5, 2004, the City Council amended Planned Development District 10 (PD-10) through the adoption of Ordinance No. 04-25, which changed the designation of the subject property from being designated for Multi-Family land uses to Commercial land uses. On July 2, 2012, the City Council amended Planned Development District 10 (PD-10) by Ordinance No. 12-13 [Case No. Z2012-006]; however, this ordinance did not change the designation or development standards for the subject property. On September 13, 2022, the Planning and Zoning Commission approved a Site Plan, and -- on September 19, 2022 -- the City Council approved an exception to the building height for the development of a Mini-Warehouse Facility. On January 10, 2023, the Planning and Zoning Commission approved an Amended Site Plan amending the building elevations for the approved Mini-Warehouse Facility.
- Conformance to the Subdivision Ordinance. The surveyor has completed the majority of the technical revisions requested by staff, and this plat -- conforming to the requirements for plats as stipulated by the Chapter 38, Subdivisions, of the Municipal Code of Ordinances -- is recommended for conditional approval pending the completion of final technical modifications and submittal requirements.
- Conditional Approval. Conditional approval of this <u>Final Plat</u> by the City Council shall constitute approval subject to the conditions stipulated in the Conditions of Approval section below.

CONDITIONS OF APPROVAL

If the City Council chooses to approve the *Final Plat* for Lots 1 & 2, Block A, Cambridge Estates Addition staff would propose the following conditions of approval:

(1) All technical comments from the Engineering, Planning and Fire Departments shall be addressed prior to the filing of this *Final Plat*; and,

(2) Any construction resulting from the approval of this <u>Final Plat</u> shall conform to the requirements set forth by the Unified Development Code (UDC), the International Building Code (IBC), the Rockwall Municipal Code of Ordinances, city adopted engineering and fire codes and with all other applicable regulatory requirements administered and/or enforced by the state and federal government.

PLANNINIG AND ZONING COMMISSION

On April 25, 2023, the Planning and Zoning Commission approved a motion to recommend approval of the *Final Plat* by a vote of 6-0, with Commissioner Llewellyn absent.

PLATTING APPLIC MASTER PLAT (PRELIMINARY F É FINAL PLAT (\$30.0 REPLAT (\$300.0 AMENDING OR	ATION FEES: \$100.00 + \$15.00 ACRE) ¹ LAT (\$200.00 + \$15.00 ACRE) ¹ 00.00 + \$20.00 ACRE) ¹ 0 + \$20.00 ACRE) ¹ 0 + \$20.00 ACRE) ¹ MINOR PLAT (\$150.00) EMENT REQUEST (\$100.00)	NOTE: THE APPLICATION IS NOT CONSIDERED ACCEPTED BY THE								
	0.00 + \$20.00 ACRE) 1 PLAN/ELEVATIONS/LANDSCAPING PLAN (\$100.00)	PER ACRE AMOUNT. 2: A \$1,000.00 FEE	FOR REQUESTS ON LESS THAN ONE ACRE, ROUND UP TO ONE (1) ACRE. WILL BE ADDED TO THE APPLICATION FEE FOR ANY REQUEST THAT ICTION WITHOUT OR NOT IN COMPLIANCE TO AN APPROVED BUILDING							
PROPERTY INFO	RMATION [PLEASE PRINT]									
ADDRESS	NE CORNER OF JOHN KING BL	VD & US 276								
SUBDIVISION	UNPLATTED		LOT BLOCK							
GENERAL LOCATION	NE CORNER OF JOHN KING BL	VD & US 276								
ZONING, SITE PL	AN AND PLATTING INFORMATION (PLEASI	E PRINT]								
CURRENT ZONING	PD 10 W/ HIGHWAY OVERLAY	CURRENT USE	VACANT							
PROPOSED ZONING	PD 10 W/ HIGHWAY OVERLAY	PROPOSED USE	MINI-WAREHOUSE							
ACREAGE	6.247 ACRES LOTS [CURRENT]	0	LOTS [PROPOSED] 2							
REGARD TO ITS /	PLATS: BY CHECKING THIS BOX YOU ACKNOWLEDGE TH PPROVAL PROCESS, AND FAILURE TO ADDRESS ANY OF S ENIAL OF YOUR CASE.	HAT DUE TO THE PASS STAFF'S COMMENTS BY	AGE OF <u>HB3167</u> THE CITY NO LONGER HAS FLEXIBILITY WITH (THE DATE PROVIDED ON THE DEVELOPMENT CALENDAR WILL							
OWNER/APPLIC/	ANT/AGENT INFORMATION [PLEASE PRINT/CHI	ECK THE PRIMARY CON	ITACT/ORIGINAL SIGNATURES ARE REQUIRED]							
	ADV ROCKWALL JOHN KING PROPERTY OWNER, LLC		URBAN STRATEGY							
CONTACT PERSON	DAVIS DEADMAN	CONTACT PERSON	BOB PRUETT							
ADDRESS	2221 LAKESIDE BLVD	ADDRESS	1100 E. CAMPBELL ROAD							
	SUITE 1260		SUITE 210							
CITY, STATE & ZIP	RICHARDSON, TX 75082	CITY, STATE & ZIP	RICHARDSON, TX 75081							
PHONE	972-832-8933	PHONE	214-295-5347							
E-MAIL	DAVIS@ADVANTAGESTORAGE.NET	E-MAIL	BOBP@URBANSTRATEGY.US							
NOTARY VERIFICATION [REQUIRED] BEFORE ME, THE UNDERSIGNED AUTHORITY, ON THIS DAY PERSONALLY APPEARED										
"I HEREBY CERTIFY THAT I AM THE OWNER FOR THE PURPOSE OF THIS APPLICATION; ALL INFORMATION SUBMITTED HEREIN IS TRUE AND CORRECT; AND THE APPLICATION FEE OF 440.00 TO COVER THE COST OF THIS APPLICATION, HAS BEEN PAID TO THE CITY OF ROCKWALL ON THIS THE 20 23. BY SIGNING THIS APPLICATION, I AGREE THAT THE CITY OF ROCKWALL (I.E. "CITY") IS AUTHORIZED AND PERMITTED TO PROVIDE INFORMATION CONTAINED WITHIN THIS APPLICATION TO THE PUBLIC. THE CITY IS ALSO AUTHORIZED AND PERMITTED TO REPRODUCE ANY COPYRIGHTED INFORMATION SUBMITTED IN CONJUNCTION WITH THIS APPLICATION, IF SUCH REPRODUCTION IS ASSOCIATED OR IN RESPONSE TO A REQUEST FOR PUBLIC INFORMATION."										
GIVEN UNDER MY HAND	AND SEAL OF OFFICE ON THIS THE <u>13+1</u> DAY OF <u>Apr</u>	202	3 Samantha Limones My Commission Expires 10/12/2026							

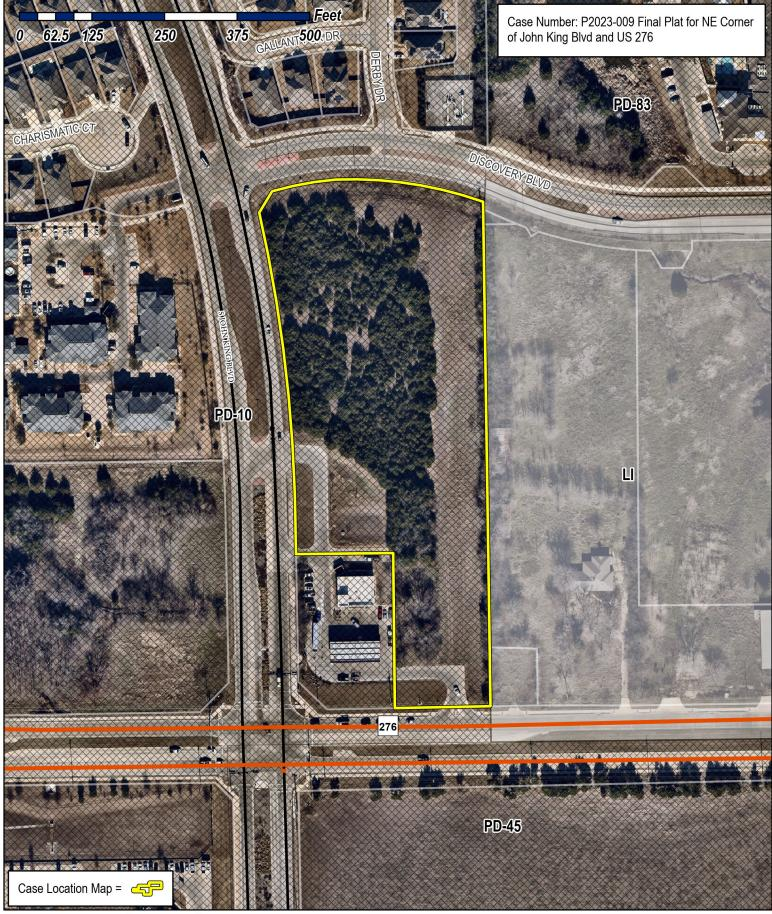
OWNER'S SIGNATURE

NOTARY PUBLIC IN AND FOR THE STATE OF TEXAS

DEVELOPMENT APPLICATION • CITY OF ROCKWALL • 385 SOUTH GOLIAD STREET • ROCKWALL, TX 75087 • [P] (972) 771-7745

1

Notary ID 1317549

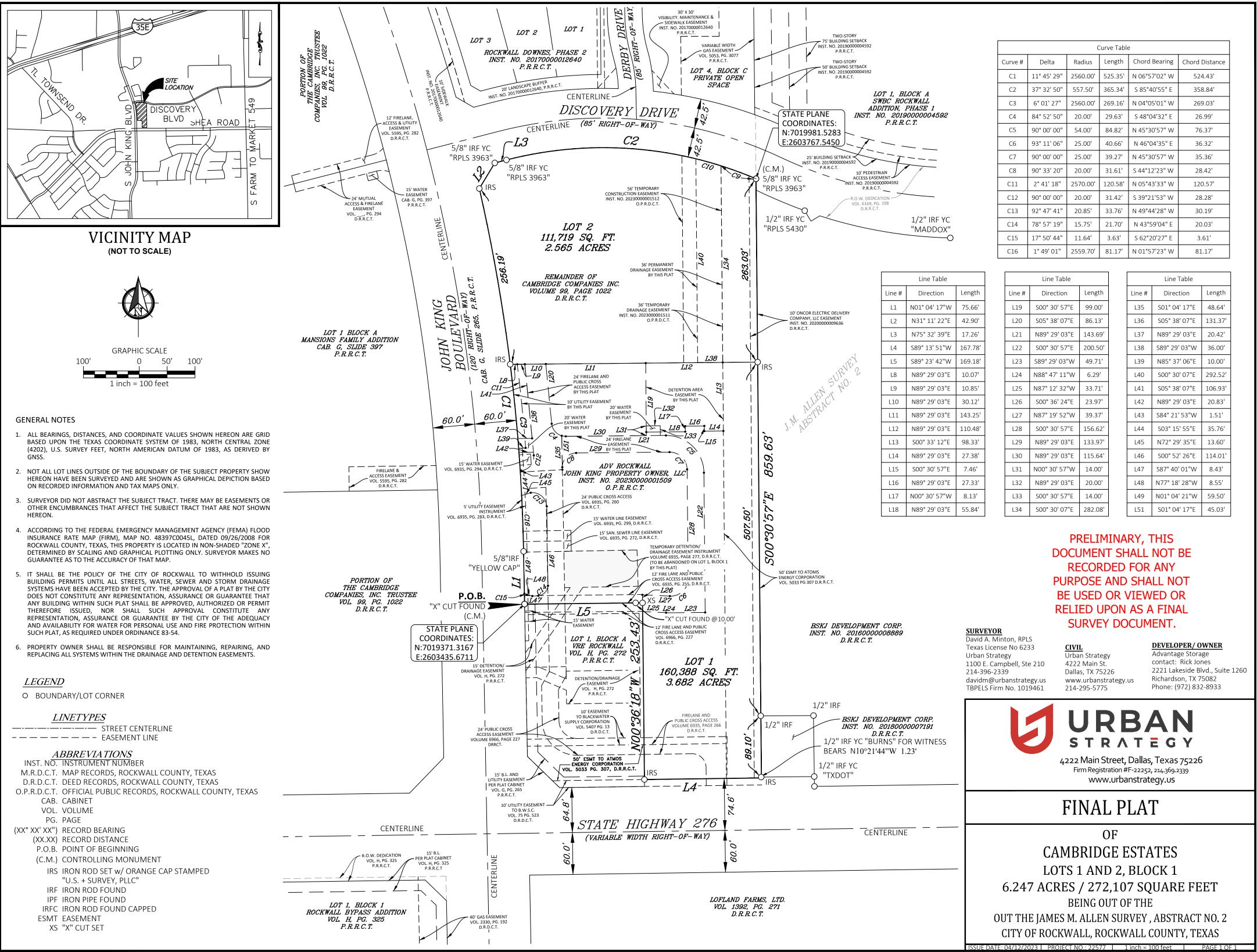




City of Rockwall Planning & Zoning Department 385 S. Goliad Street Rockwall, Texas 75087 (P): (972) 771-7745 (W): www.rockwall.com

The City of Rockwall GIS maps are continually under development and therefore subject to change without notice. While we endeavor to provide timely and accurate information, we make no guarantees. The City of Rockwall makes no warranty, express or implied, including warranties of merchantability and fitness for a particular purpose. Use of the information is the sole responsibility of the user.





OWNER'S CERTIFICATION STATE OF TEXAS COUNTY OF ROCKWALL

WHEREAS The Cambridge Companies, Inc., Trustee, and ADV Rockwall John King Property Owner, LLC, are the sole owners of a 272,107 square foot or a 6.247 acre tract of lar in the James M. Allen Survey, Abstract No. 2, City of Rockwall, Rockwall County, Texas, being a part of that tract of land described to said Cambridge Companies Inc. by Genera Warranty Deed recorded in Volume 99, Page 1022, Deed Records, Rockwall County, Texas (D.R.R.C.T.), and being all of that tract of land described to said ADV Rockwall John H Property Owner, LLC, by Special Warranty Deed recorded in Instrument No. 2023000001509, Official Public Records, Dallas County, Texas (O.P.R.D.C.T.), and being more part described as follows:

BEGINNING (P.O.B.) at an "X" cut found for the Northwest corner of Lot 1, Block A, VRE Rockwall, an Addition to the City of Rockwall, Rockwall County, Texas, according to the thereof recorded in Volume H, Page 272, Plat Records, Rockwall County, Texas (P.R.R.C.T.); same being in the east Right-of-Way (R.O.W.) line of John King Boulevard (a 120' R. established by R.O.W. Dedication Plat for S.H. No. 205 Bypass, recorded in Volume G, Page 265, P.R.R.C.T.;

THENCE with the East R.O.W. line of said John King Boulevard, the following courses and distances:

North 01 degrees 04 minutes 17 seconds West, a distance of 75.66 feet to a 5/8 inch iron rod found with plastic yellow cap for the beginning of a tangent curve to the l having a radius of 2560.00 feet, a central angle of 11 degrees 45 minutes 29 seconds, a chord bearing and distance of North 06 degrees 57 minutes 02 seconds West, 5

With said curve to the left, passing a 1/2" iron rod set with an orange plastic cap stamped "U.S. Plus Survey" at an arc length of 269.16 feet, and continuing a total arc 525.35 feet to a 1/2" iron rod set with an orange plastic cap stamped "U.S. Plus Survey", being the intersection of the East R.O.W. line of said John King Boulevard and South R.O.W. line of Discovery Drive (an 85 foot R.O.W.);

THENCE North 31 degrees 11 minutes 22 seconds East, with said intersection, a distance of 42.90 feet to a 5/8 inch iron rod with plastic yellow cap stamped "RPLS 3963" in th R.O.W. line of said Discovery Drive;

THENCE with the South R.O.W. line of said Discovery Drive, the following courses and distances:

NORTH 75 degrees 32 minutes 39 seconds East, a distance of 17.26 feet to a 5/8 inch iron rod found with plastic yellow cap stamped "RPLS 5963", being the beginning tangent curve to the right, having a radius of 557.50 feet, a central angle of 37 degrees 32 minutes 50 seconds, and a chord bearing and distance of South 85 degrees 4 minutes 55 seconds East, 358.84 feet;

With the South line of said Discovery Drive, and said cure to the right, an arc length of 365.34 feet to a 5/8 inch iron rod found with plastic yellow cap stamped "RPLS 5 the Northeast corner of the herein described tract:

THENCE South 00 degrees 30 minutes 57 seconds East, along the South R.O.W. line of said Discovery Drive, and the West line of a tract of land described to BSKJ Development General Warranty Deed recorded in Instrument No. 20160000008889, D.R.R.C.T., passing a 1/2 inch iron rod set with plastic orange cap stamped "U.S. Plus Survey" for references and the statement of the statement distance of 263.03 feet, passing a 1/2 inch iron rod found for reference at a distance of 507.50 feet, and continuing a total distance of 859.63 feet to a 1/2 inch iron rod set with orange cap stamped "U.S. Plus Survey" in the north Right-of-Way line of State Highway 276 (a variable width Right-of-Way), from which a 1/2" iron rod found for reference be 10°21'44" West a distance of 1.23 feet;

THENCE South 89°13'51" West, with the north Right-of-Way line of said State Highway 276, a distance of 167.78 feet, to a 1/2 inch iron rod set with plastic orange cap stampe Plus Survey" in the east line of aforesaid Lot 1, Block A;

THENCE with said Lot 1, Block A, the following courses:

North 00°36'18" West, a distance of 253.43 feet, to an "X" cut set in concrete, from which an "X" cut in concrete found for reference bears South 89°23'42" West a dist 10.00 feet:

South 89°23'42" West, a distance of 169.18 feet, to the POINT OF BEGINNING (P.O.B.) and containing 272,107 square foot or a 6.247 acres of land, more or less.

NOW THEREFORE, KNOW ALL MEN BY THESE PRESENTS:

STATE OF TEXAS COUNTY OF ROCKWALL §

I, The Cambridge Companies, Inc., Trustee, acting by and through it's duly authorized agent, James J. Melino, and ADV Rockwall John King Property Owner, LLC, acting by and the companies of the ____, the undersigned owner(s) of the land shown on this plat, and designated herein as the CAMBRIDGE ESTATES subdivision to the it's duly authorized agent, Rockwall, Texas, and whose name is subscribed hereto, hereby dedicate to the use of the public forever all streets, alleys, parks, water courses, drains, easements and public thereon shown on the purpose and consideration therein expressed. I (we) further certify that all other parties who have a mortgage or lien interest in the CAMBRIDGE ESTAT subdivision have been notified and signed this plat. I (we) understand and do hereby reserve the easement strips shown on this plat for the purposes stated and for the mutua accommodation of all utilities desiring to use or using same. I (we) also understand the following;

1. No buildings shall be constructed or placed upon, over, or across the utility easements as described herein.

2. Any public utility shall have the right to remove and keep removed all or part of any buildings, fences, trees, shrubs, or other growths or improvement which in any way endanger or interfere with construction, maintenance or efficiency of their respective system on any of these easement strips; and any public utility shall at all times have the ingress or egress to, from and upon the said easement strips for purpose of construction, reconstruction, inspecting, patrolling, maintaining, and either adding to or removing of their respective system without the necessity of, at any time, procuring the permission of anyone.

- 3. The City of Rockwall will not be responsible for any claims of any nature resulting from or occasioned by the establishment of grade of streets in the subdivision.
- 4. The developer and subdivision engineer shall bear total responsibility for storm drain improvements.

5. The developer shall be responsible for the necessary facilities to provide drainage patterns and drainage controls such that properties within the drainage area are not affected by storm drainage from the development.

6. No house dwelling unit, or other structure shall be constructed on any lot in this addition by the owner or any other person until the developer and/or owner has comp all requirements of the Subdivision Regulations of the City of Rockwall regarding improvements with respect to the entire block on the street or streets on which property abu including the actual installation of streets with the required base and paving, curb and gutter, water and sewer, drainage structures, storm structures, storm sewers, and alle according to the specifications of the City of Rockwall; or

Until an escrow deposit, sufficient to pay for the cost of such improvements, as determined by the city's engineer and/or city administrator, computed on a private commercia basis, has been made with the city secretary, accompanied by an agreement signed by the developer and/or owner, authorizing the city to make such improvements at prevai private commercial rates, or have the same made by a contractor and pay for the same out of the escrow deposit, should the developer and/or owner fail or refuse to install t required improvements within the time stated in such written agreement, but in no case shall the City be obligated to make such improver ents itself. Such deposit may be u owner and/or developer as progress payments as the work progresses in making such improvements by making certified requisitions to the city secretary, supported by evide work done; or

Until the developer and/or owner files a corporate surety bond with the city secretary in a sum equal to the cost of such improvements for the designated area, guaranteeing the installation thereof within the time stated in the bond, which time shall be fixed by the city council of the City of Rockwall.

I (we) further acknowledge that the dedications and/or exaction's made herein are proportional to the impact of the Subdivision upon the public services required in order that the development will comport with the present and future growth needs of the City; I (we), my (our) successors and assigns hereby waive any claim, damage, or cause of action that I (we) may have as a result of the dedication of exactions made herein

Date: ____

The Cambridge Companies, Inc., Trustee

§

James J. Melino

STATE OF TEXAS COUNTY OF NAME §

Before me, the undersigned authority, on this day personally appeared James J. Melino, known to me to be the person whose name is subscribed to the foregoing instrument acknowledged to me that he executed the same for the purposes and considerations therein expressed and in the capacity therein stated and as the act and deed therein state

Given under my hand and seal of office, this ____ day of _____, 2023.

	GENERAL NOTES								
and situated	 GENERAL NOTES ALL BEARINGS, DISTANCES, AND COORDINATE VALUES SHOWN HEREON ARE GRID BASED UPON THE TEXAS COORDINATE SYSTEM OF 1983, NORTH CENTRAL ZONE (4202), U.S. SURVEY FEET, NORTH AMERICAN DATUM OF 1983, AS DERIVED BY GNSS. 	This minor plat is hereby approved i of the City of Irving.	n accordance with Section 1.13	3.5 of the Unified Developn	nent Code				
ral King rticularly	 NOT ALL LOT LINES OUTSIDE OF THE BOUNDARY OF THE SUBJECT PROPERTY SHOW HEREON HAVE BEEN SURVEYED AND ARE SHOWN AS GRAPHICAL DEPICTION BASED ON RECORDED INFORMATION AND TAX MAPS ONLY. 								
ne Map R.O.W.), as	3. SURVEYOR DID NOT ABSTRACT THE SUBJECT TRACT. THERE MAY BE EASEMENTS OR OTHER ENCUMBRANCES THAT AFFECT THE SUBJECT TRACT THAT ARE NOT SHOWN HEREON.	Planning & Zoning Commission,	Chairman						
,,	4. ACCORDING TO THE FEDERAL EMERGENCY MANAGEMENT AGENCY (FEMA) FLOOD INSURANCE RATE MAP (FIRM), MAP NO. 48397C0045L, DATED 09/26/2008 FOR ROCKWALL COUNTY, TEXAS, THIS PROPERTY IS LOCATED IN NON-SHADED "ZONE X", DETERMINED BY SCALING, AND, CRADUCAL PLOTTING, ONLY, SUBJECTION FOR ANY FEMALET TO THE SCALING, AND, CRADUCAL PLOTTING, ONLY, SUBJECT, DO EVALUATION TO THE SCALING, AND, CRADUCAL PLOTTING, ONLY, SUBJECT, DO EVALUATION TO THE SCALING, AND, CRADUCAL PLOTTING, ONLY, SUBJECT, DO EVALUATION TO THE SCALING, AND, CRADUCAL PLOTTING, ONLY, SUBJECT, DO EVALUATION TO THE SCALING, AND, CRADUCAL PLOTTING, ONLY, SUBJECT, DO EVALUATION, DETERMINED BY SCALING, AND, CRADUCAL PLOTTING, ONLY, SUBJECT, DO EVALUATION, DO EVALUATION, DO EVALUATION, DO EVALUATION, DO EVALUATION (SCALING, AND, CRADUCAL PLOTTING, ONLY, SUBJECT, DO EVALUATION, DO EVALUATION, DO EVALUATION, DO EVALUATION, DO EVALUATION (SCALING, AND, CRADUCAL PLOT, DO EVALUATION, DO EVALUATION, DO EVALUATION, DO EVALUATION, DO EVALUATION (SCALING, AND, CRADUCAL PLOT, DO EVALUATION, DO EVALU	Date							
left, 524.43 feet; : length of the he South	 SCALING AND GRAPHICAL PLOTTING ONLY. SURVEYOR MAKES NO GUARANTEE AS TO THE ACCURACY OF THAT MAP. 5. IT SHALL BE THE POLICY OF THE CITY OF ROCKWALL TO WITHHOLD ISSUING BUILDING PERMITS UNTIL ALL STREETS, WATER, SEWER AND STORM DRAINAGE SYSTEMS HAVE BEEN ACCEPTED BY THE CITY. THE APPROVAL OF A PLAT BY THE CITY DOES NOT CONSTITUTE ANY REPRESENTATION, ASSURANCE OR GUARANTEE THAT ANY BUILDING WITHIN SUCH PLAT SHALL BE APPROVED, AUTHORIZED OR PERMIT THEREFORE ISSUED, NOR SHALL SUCH APPROVAL CONSTITUTE ANY REPRESENTATION, ASSURANCE OR GUARANTEE BY THE CITY OF THE ADEQUACY AND AVAILABILITY FOR WATER FOR PERSONAL USE AND FIRE PROTECTION WITHIN SUCH PLAT, AS REQUIRED UNDER ORDINANCE 83-54. 	APPROVED: I hereby certify that the above an the City Council of the City of Roo This approved shall be invalid un Clerk if Rockwall County, Texas, v	ess the approved plat for su	, 2023 ch addition is recorded in	n the office of the County				
g of a 40	6. PROPERTY OWNER SHALL BE RESPONSIBLE FOR MAINTAINING, REPAIRING, AND REPLACING ALL SYSTEMS WITHIN THE DRAINAGE AND DETENTION EASEMENTS.	WITNESS OUT HANDS, this	_day of,	2023.					
5963" for		Mayor, City of Rockwall	City Secretary	City Engine	eer				
nt Corp., by ence at a iith plastic ears North		SURVEYOR'S CERTIFICATE STATE OF TEXAS § COUNTY OF ROCKWALL §							
ed "U.S.		NOW. THEREFORE KNOW ALL MEN BY THESE F							
tance of		That I, David A. Minton, do hereby certify that shown thereon were properly places under my		PRELIMINA					
		Dated this the day of, 2023.		DOCUMENT SH RECORDED	IALL NOT BE				
		David A. Minton, RPLS Texas License No 6233		PURPOSE AND BE USED OR V	SHALL NOT /IEWED OR				
through		STATE OF TEXAS § COUNTY OF HUNT §		RELIED UPON SURVEY DO					
e City of places TES ial use and		Before me, the undersigned authority, a nota known to me to be the person whose name is purposes and considerations therein expressed	subscribed to the foregoing instrur	ment and acknowledged to me	that he executed the same for the				
ay e right of g all or part		Given under my hand and seal of office, this th	e day of, 2023.						
		Notary Public, in and for the State of Texas							
t adversely plied with									
uts, eys, all ial rate ailing the ised by the			SURVEYOR David A. Minton, RPLS Texas License No 6233 Urban Strategy 1100 E. Campbell, Ste 210 214-396-2339 davidm@urbanstrategy.us TBPELS Firm No. 1019461	<u>CIVIL</u> Urban Strategy 4222 Main St. Dallas, TX 75226 www.urbanstrategy.us 214-295-5775	DEVELOPER/ OWNER Advantage Storage contact: Rick Jones 2221 Lakeside Blvd., Suite 1260 Richardson, TX 75082 Phone: (972) 832-8933				
ence of			5	URB STRAT 4222 Main Street, Dal	EGY				
	ADV Rockwall John King Property Owner, LLC			Firm Registration #F-22 WWW.urbansti	252, 214.369.2339				
	By: Date: ***REPRESENTATIVE***			FINAL PLA	AT				
	STATE OF TEXAS§COUNTY OF NAME§		OF CANADDID OD DOT ATTEC						
	Before me, the undersigned authority, on this day personally appeared, known to me to be the prince instrument and acknowledged to me that he executed the same for the purposes and considerations therein expressed and deed therein stated.	person whose name is subscribed to the foregoing I and in the capacity therein stated and as the act	LC	AMBRIDGE EST DTS 1 AND 2, BL	JOCK 1				
t and ited.	Given under my hand and seal of office, this day of, 2023.			6.247 ACRES / 272,107 SQUARE FEET 2548 COUNTY ROAD 2526					
	Notary Public, in and for the State of Texas		CITY OF ROO	CKWALL, ROCKWAL	Y , ABSTRACT NO. 2 L COUNTY, TEXAS				
			ISSUE DATE: 03/01/2023 PR	UJECT NO.: 225// T 1 inch	= 100 feet PAGE 2 OF 2 68				

Notary Public, in and for the State of Texas

CLOSURE SHEET

P.O.B.: North: 7019371.32' East: 2603435.67'

Segment #1 : Line

Course: N01° 04' 17"W Length: 75.66' North: 7019446.96' East: 2603434.26'

Segment #2 : Curve

Length: 525.35' Radius: 2560.00' Delta: 011° 45' 28.60" Tangent: 263.60' Chord: 524.43' Course: N06° 57' 02"W Course In: S88° 55' 42"W Course Out: N77° 10' 14"E RP North: 7019399.08' East: 2600874.70' End North: 7019967.54' East: 2603370.79'

Segment #3 : Line

Course: N31° 11' 22"E Length: 42.90' North: 7020004.24' East: 2603393.01'

Segment #4 : Line

Course: N75° 32' 39"E Length: 17.26' North: 7020008.55' East: 2603409.72'

Segment #5 : Curve

Length: 365.34' Radius: 557.50' Delta: 037° 32' 49.81" Tangent: 189.50' Chord: 358.84' Course: S85° 40' 55"E Course In: S14° 27' 20"E Course Out: N23° 05' 30"E RP North: 7019468.70' East: 2603548.89' End North: 7019981.53' East: 2603767.55'

Segment #6 : Line

Course: S00° 30' 57"E Length: 859.63' North: 7019121.93' East: 2603775.28' Segment #7 : Line

Course: S89° 13' 51"W Length: 167.78' North: 7019119.68' East: 2603607.52'

Segment #8 : Line

Course: N00° 36' 18"W Length: 253.43' North: 7019373.10' East: 2603604.84'

Segment #9 : Line

Course: S89° 23' 42"W Length: 169.18' North: 7019371.31' East: 2603435.67'

 Perimeter:
 2593.11'
 Area:
 6.2467acres

 Error Closure:
 0.01
 Course:
 \$18" E

 Error North:
 -0.005
 East:
 0.002

Precision 1: 246911.00

The Basis of Bearing is the State Plane Coordinate System, Texas North Central Zone 4202, North American Datum 1983, Adjustment Realization 2011.

ISSUE DATE: 04/14/2023 PROJECT NO.: 22577

CLOSURE SHEET

CAMBRIDGE ESTATES LOTS 1 AND 2, BLOCK 1 6.247 ACRES / 272,107 SQUARE FEET 2548 COUNTY ROAD 2526 BEING OUT OF THE OUT THE JAMES M. ALLEN SURVEY , ABSTRACT NO. 2 CITY OF ROCKWALL, ROCKWALL COUNTY, TEXAS

JURBAN STRATEGY 4222 Main Street, Dallas, Texas 75226 Firm Registration #F-1019461, 24.396-3339 www.urbanstrategy.us

PRELIMINARY, THIS DOCUMENT SHALL NOT BE RECORDED FOR ANY PURPOSE AND SHALL NOT BE USED OR VIEWED OR RELIED UPON AS A FINAL SURVEY DOCUMENT.

59 PAGE 1 OF :

YAC Year End Review 2022-2023



New To Join This Year

Ellie - Freshman at Rockwall High School

Contessa - Sophomore at Rockwall High School


James - Junior at Rockwall-Heath High School

Payton - Junior at Rockwall High School

Kaylen - Sophomore at Rockwall High School

Graduating Seniors

Sorry to Say Goodbye ...





Karmen Plans to attend The University of Houston, studying Public Policy to become a City Manager. Morgan Plans to attend Baylor University and major in business. Jaxson Plans to attend Collin College for 4 years to obtain a Construction management degree.

October Meeting

At our first meeting of the year we...



- played icebreaker games to get to know each other
- took our oaths of offices
- started to plan for the year by electing our officer positions
- Chair: Jaxson Stuart Vice Chair: Keaton Steen
- Secretary: Emily Nielsen Historian: James Martinez

November Meeting

Building Inspector tour

Met with Bill and Rusty and toured three homes, all in different stages of the building process we learned about...

- the importance of a good foundation
- carbon monoxide detectors
- what building inspections checks for to ensure homes and occupants are safe



November 13th- Escape Room

Our Social Bonding Event:

- We went to Shenanigans and did an escape room
- We bonded as a team through extreme stress
- Using teamwork we were able to find the code and escape the room







November 16th-Teen Court

We visited Royse City's Teen Court program and served as jurors. We listened to cases and decided the sentence of teens who committed class 4 misdemeanors who pleaded guilty or no contest.





December Meeting

- Guest speaker was Paul Liston, who serves our community as the Rockwall Municipal Court Prosecutor and the Royse City Municipal (and Teen) Court Judge.
- We learned about the Teen Court
- We learned how even you can possibly face the same amount of time if you're guilty by association.





January Meeting

Our guest speakers were Kenda Culpepper and Lt. Aaron McGrew.

- We learned about our county's legal system from the beginning, the police, to the end, a trial
- Mrs. Culpepper explained to us the process of trying a case
- Lt. McGrew explained to us how the police department adapts to crime surges in Rockwall
- They both discussed how their jobs intertwine



February 4-5th- YAC Summit

We attended the YAC Summit hosted by Dallas.

- We did stations that taught us valuable information like elevator speeches.
- We were given scenarios and had to learn to communicate to figure out the best possible solution.
- We learned teamwork and strategies that we could implement into our YAC Program





February 4-5th- YAC Summit

We attended a social at Bowl Games. We played several rounds of "football bowling" and bonded as a team.

On the last day we learned about the importance of teamwork and

communication





February Meeting

Our guest speaker was Mr. Brian Brooks from the NTX Municipal Water District:

- We learned how water is collected, transported, and distributed across the district.
- We learned how the district is responding to the growth of Rockwall County and its need for water.
- We learned the innovative ways in which the district filters and recycles water.





Teen Dating Violence Awareness Month Proclamation



Whereas . according to the National Coalition Against Teen Dating Volence:

 Each year, around 12 percent of American high schoolers expensation physical or sexual violence at the hands of an intervate partner;

- Dategravitations can also occur on social model, online, and through other electronic communication in the form of cybertraking, nonconsensual distribution of internate images, and other technology facilitated huma; and
- Teels dating violence is défined as "physical, assuut, or psychological i emusional abuse within a dating relationship among adolescents," and

Character. If the makers are instructed and shown proper matternetups, the mak of volumes in youth dating will go down; and

Chicrosoft if tooragers are educated on the consequences of actions fruit are classified as violence, the result will be eventuress of during violence and how to avoid it; and

Wheness a seen voience can easily occur through the use of rechnology and can greatly affect a teen's mental state and harm them without ever physically talking to this offender; and

Highest those who are abused often don't lawe the mistcoship for many reasons, auch as faur that the abuset's voltent behavior will socialize if he or the trues to leave, for hope that the abuser may dramp, or relations or quinting basis that prevents a paron from lawing.

When Whetgers: I know fourter, they or of the Cory of flockwell Trais, to headly problem the month of Federmany as Teeta Dating Violence Awatements Month in the Cory of Rodwall derexange al cetters to help mass avarements about sen dating visions ince community, to support organizations that am to endicate the crime and to seal these affected.

€ Officies Officeof, I hereanto set my hand and official set the 21th day of February.



Rebin Fowler, Mayo



April Meeting

We had City Manager Mary Smith talk to YAC

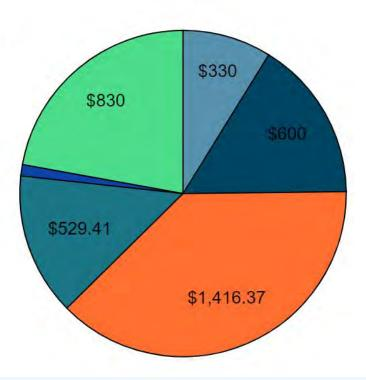
- She discussed what a average day looks like for her
- She talked about her job: what she does and who she's overseeing



Year Budget

YAC Budget Review

- Team Building Escape Room
- YAC Summit Registration Fees
- YAC Summit Hotel Stay
- Lunch, Parking, and other Expenses for Summit
- YAC Polo Shirts
- 🛢 Unused Funds



Budget Considerations

- 2023 YAC Summit was local (Dallas, TX)
 - 2024 Summit location unknown, additional funding may be necessary.
- 2023 Student sponsorship (Heath & Fate) 750.00
 - 2024 Sponsorship money currently unknown

Thank you, Mrs.Kristy!

I think it's safe to say from the bottom of our hearts - The seniors will miss you, and you have taught us some valuable life lessons. Thank you for the laughters and the fun times. Until next year!

Favorite Memory of the Year!!

Jaxson-I have many favorite memories throughout this year. I enjoyed attending teen court, touring unfinished houses, listening to Mrs. Kenda Culpepper and Lt. Aaron McGrew, and leading my peers at the YAC Summit.

Morgan- Some of my favorite memories

throughout my time on YAC has been attending teen court this year and meeting with the fire department last year. I am so grateful to have been apart of this wonderful organization!

Keaton- My favorite memories from this year is our night serving on the jury of Teen Court, getting to hear from Mrs. Culpepper and Lt. McGrew at our February meeting, and getting to know my fellow YAC members better at the YAC Summit in February.

Ellie- My favorite memory is being able to bond with this amazing group of people at the YAC summit, and especially football bowling. Emily- I loved attended the summit with these amazing people. Being able to bond and create so many new memories with everyone created a strong team This program has taught me valuable skills.

James- Getting to bond with this amazing team and develop the quality skills to be able to run a city and learn more into detail about our local government was a blast!!

Karmen- I had fun doing teen court and getting to see the court process in action.

Contessa-My favorite YAC memory is when went to building sites around Rockwall and learned about all of the work that goes into zoning and building structures within the city. Kaylen- My favorite memory was getting to bond with everyone at the seminar in Dallas

Miriam-My favorite memory was all of us going to the summit together and the football/bean bag game I had an amazing time and I'm glad I got to spend it with my amazing YAC group!

Maddoc- My favorite memory was going to the neighborhood development and getting to see all the houses getting built and the different stages of constructions

Payton-I loved getting to go to teen court and experience that, and i loved riding in the van to the YAC summit and sharing laughters.

Thank you, Council Members!

CREDITS: This presentation template was created by **Slidesgo**, including icons by **Flaticon** and infographics & images by **Freepik**



MEMORANDUM

TO:Mary Smith, City ManagerCC:Honorable Mayor and City CouncilFROM:Kristy Teague, City Secretary/Asst. to the City ManagerDATE:May 1, 2023SUBJECT:(RE)APPOINTMENTS TO HISTORIC PRESERVATION AND MAIN ST.
BOARDS

Attachments Chad Fogg - MSAB app Allison McNeely app (HPAB)

Summary/Background Information

Councilman Moeller is the liaison to the city's Historic Preservation Advisory Board (HPAB) and the Main Street Advisory Board (MSAB). He would like Council to consider the following:

- Appoint Chad Fogg to the MSAB for a partial term to run thru Jan. of 2025 (replacing Eva Cannon).
- Appoint Allison McNeely to the HPAB for a partial term to run thru Aug. of 2024 (replacing Alma McClintock).
- Reappoint Tiffany Miller to the HPAB for a term to run thru Aug. of 2024.

The applications submitted by Mr. Fogg and Mrs. McNeely are included here for Council's review (see two next pages).

Action Needed (See above)

Teague, Kristy

Subject:

FW: Boards & Commissions - Chad Fogg

Sent: Sunday, April 16, 2023 11:31 PM



NAME & ADDRESS Chad Fogg Street Address: City: Rockwall State: Texas Zip Code: 75087

VOTER REGISTRATION Registered Voter: Yes

Voter Registration Nimber: 1042920396

PHONE NUMBER & EMAILPhone:Email:

PERSONAL DETAILS

I have lived in Rockwall for over 20 years. I am Deputy Constable for Rockwall County PCT.1 and I am also an IT Engineer for over 32 Years. I live in Castle Ridge Estates and I love trying to improve Rockwall anywhere I can.

I am part of a couple of boards in Rockwall and I love dedicating my time for great causes.

BOARDS & COMMISSIONS OF INTEREST

Main Street Advisory Board (MSAB) - additional Q&A below

Interested in Special Committee or Projects? Yes

ART COMMISSION

MAIN STREET BOARD

You can edit this submission and view all your submissions easily.

Subject:

FW: Boards & Commissions - Allison McNeely

Sent: Saturday, April 1, 2023 2:22 PM



NAME & ADDRESS

Allison McNeely Street Address: 505 Williams St City: Rockwall State: Texas Zip Code: 75087

VOTER REGISTRATION

Registered Voter: Yes **Voter Registration Nimber:** 1042990294

PHONE NUMBER & EMAIL

Phone:

& EN	AIL
Email:	

PERSONAL DETAILS

I have lived in Old Town Rockwall since 2019. We moved here after we purchased our home on Williams St and spent 9 months renovating it for our family of 8.

I am a stay at home Mom of 6 kids, 4 of whom attends RISD schools and 2 of whom are homeschooled by me.

I am a former employee of RISD (2001-2008) and my husband and I have lived in the Lake Ray Hubbard area for over 20 years.

BOARDS & COMMISSIONS OF INTEREST

Historic Preservation Advisory Board (HPAB)

Interested in Special Committee or Projects? No

ART COMMISSION

MAIN STREET BOARD



Building Inspections Department <u>Monthly Report</u>

March 2023

Permits

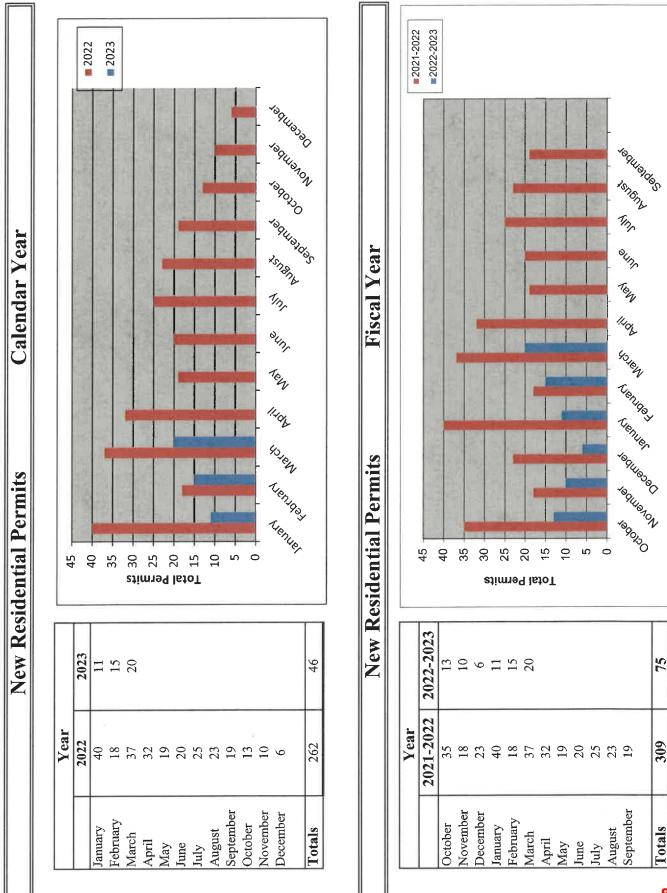
Total Permits Issued:	312
Building Permits:	32
Contractor Permits:	280
Total Commercial Permit Values:	\$190,928,049.90
Building Permits:	\$189,866,475.00
Contractor Permits:	\$1,061,574.90
Total Fees Collected:	\$278,577.39
Building Permits:	\$243,685.83
Contractor Permits:	\$34,891,56

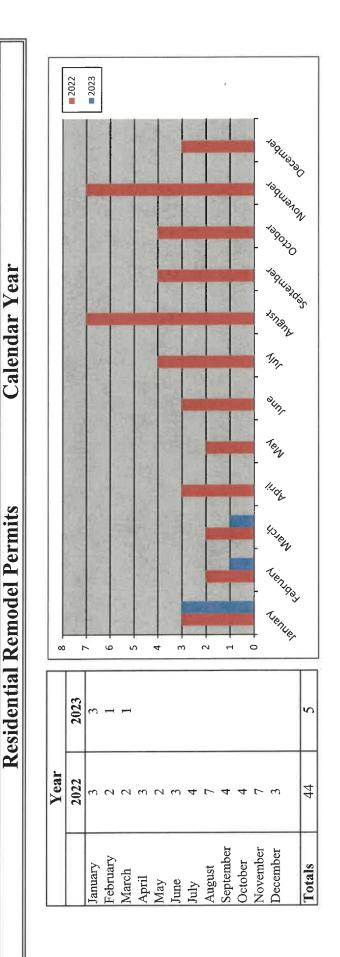
Board of Adjustment Cases:

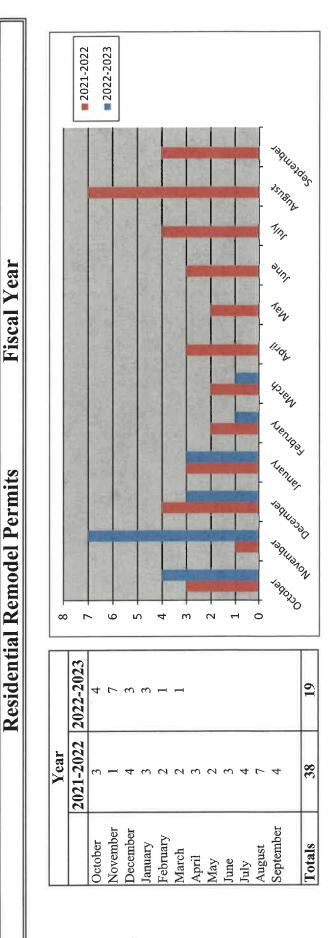
Board of Adjustment

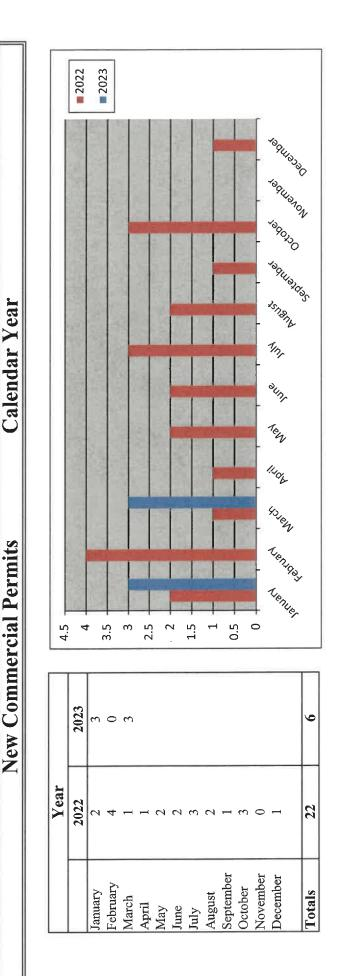
City of Rockwall PERMITS ISSUED - Summary by Type and Subtype For the Period 3/1/2023 to 3/31/2023

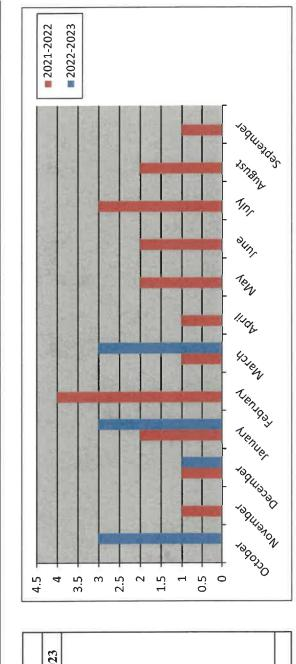
Type/Subtype	# of Permits Issued	Valuation of Work	Fees Charged
Commercial Building Permit	60	\$190,928,049.90	\$167,026.76
Accessory Building Permit	2	10,975.00	\$264.73
Addition	2	5,021,000.00	\$69,674.31
Backflow Permit	1	1,500.00	\$82.11
Certificate of Occupancy	10		\$757.50
Demolition	2		\$102.00
Electrical Permit	4	56,576.00	\$998.83
Fence Permit	1		\$51.00
Irrigation Permit	2		\$4,436.37
Mechanical Permit	3	32,600.00	\$632.67
New Construction	3	184,834,500.00	\$82,438.83
Plumbing Permit	6	43,700.00	\$1,319.64
Remodel	5	619,045.90	\$4,309.77
Roofing Permit	1 .	50,000.00	\$76.50
Sign Permit	14	258,153.00	\$1,066.50
Temporary Certificate of Occupancy	2		\$612.00
Temporary Construction Trailer	2		\$204.00
Residential Building Permit	252		\$111,550.63
Accessory Building Permit	5		\$405.14
Backflow Permit	1		\$76.50
Concrete Permit	6		\$572.06
Demolition	3		\$153.00
Driveway Permit	1		\$134.64
Electrical Permit	7		\$635.00
Fence Permit	46		\$2,334.00
Generator	6		\$915.00
rrigation Permit	29		\$2,134.50
Mechanical Permit	11		\$1,395.00
New Single Family Residential	20		\$90,902.82
Dutdoor Kitchen Permit	1		\$127.50
Patio Cover/Pergola	7		\$871.14
Plumbing Permit	38		\$2,923.50
⊃ool	8		\$1,261.00
Remodel	1		\$51.00
Retaining Wall Permit	3		\$204.00
Roofing Permit	35		\$2,676.00
Solar Panel Permit	8		\$2,966.83
Fakeline - Seawall	1		\$51.00
Window & Door Permit	15		\$761.00
Totals:	312		\$278,577.39







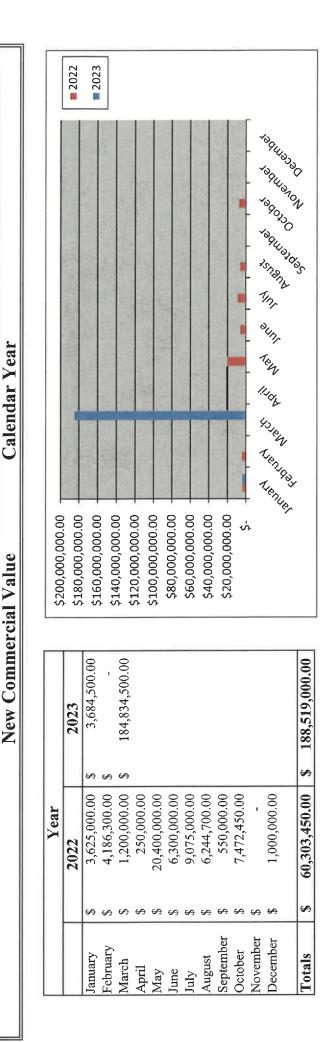


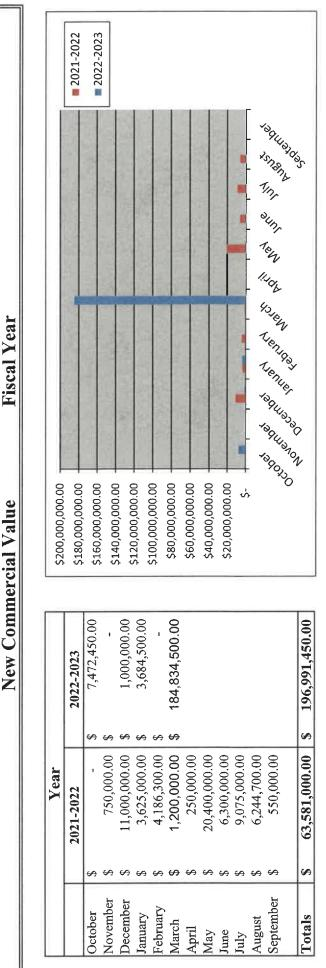


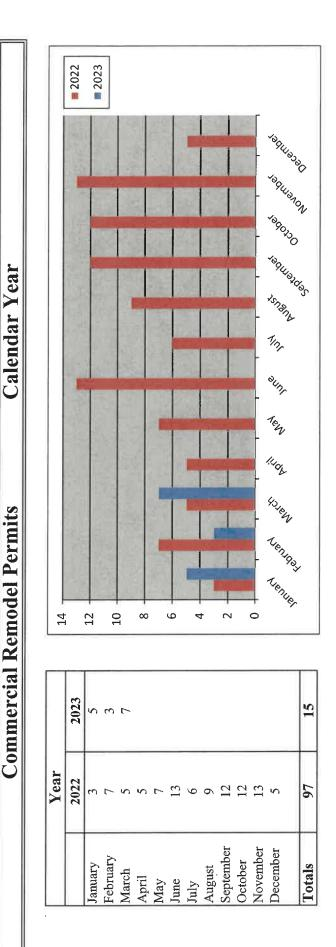
Fiscal Year

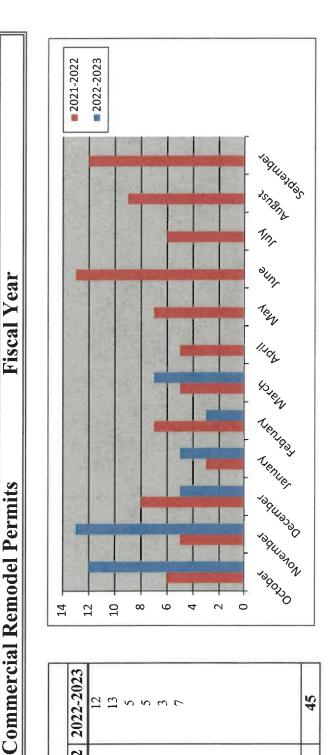
New Commercial Permits

	2022-2023	ε	0	1	ę	0	£							10
Year	2021-2022	0	1	1	2	4	1	1	2	6	ŝ	2	1	20
		October	November	December	January	February	March	April	May	June	July	August	September	Totals

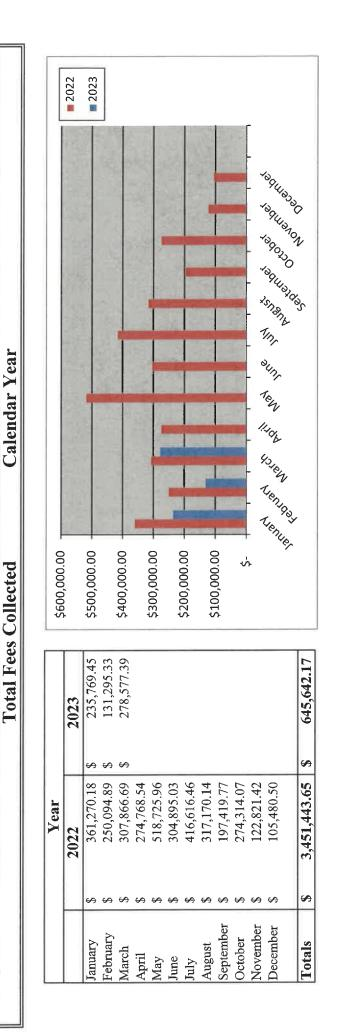


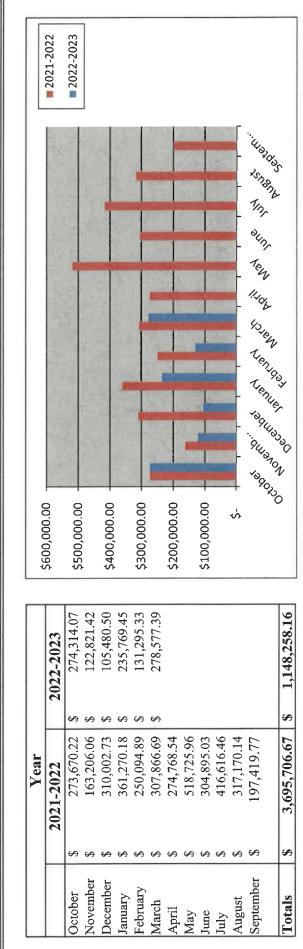






	Year	
	2021-2022	2022-2023
October	9	12
November	5	13
December	∞	5
January	n	5
February	7	ę
March	5	7
April	5	
May	7	
June	13	
July	9	
August	6	
September	12	
Totals	86	45
	>	





Fiscal Year

Total Fees Collected

Page 1

1:51:45PM

CERTIFICATES OF OCCUPANCY ISSUED

For the Period 3/1/2023 to 3/31/2023

Permit Number Application Date Issue Date	Permit Type Subtype Status of Permit Business Name	Site Address Parcel Number Subdivision Name Plan Number	Valuation	Total Fees Total SQFT	Fees Paid
COM2023-1041 03/14/2023 03/28/2023	Commercial Building Permit Certificate of Occupancy ISSUED Precision Global Corp	106 W KAUFMAN ST		\$76.50 2,007.00	\$76.50
Contact Type	Contact Name Business Phone	Contact Address			
Business Owner	Brian Sullivan 214-769-7291	106 W Kaufman St	Rockwall	TX	75087
Property Owner	Brian Sullivan	106 W Kaufman St	Rockwall	ТХ	75087
Contractors					
COM2023-1135 03/20/2023 03/31/2023	Commercial Building Permit Certificate of Occupancy ISSUED Providence Title Co.	560 E INTERSTATE 30, 120, ROCKWALL, TX, 75087		\$75.00 2,300.00	\$75.00
Contact Type	Contact Name Business Phone	Contact Address			
Business Owner	Dan Foster 817-483-9100	5001 US Hwy 287, S. 105	Arlington	ТХ	76017
Property Owner	LOTL HOLDINGS, LLC.	320 PORTVIEW PL	ROCKWALI	_ тх	75032
Inspection Report	t (Jason Potts	1160 Horizon Road	Rockwall	ТХ	75032
Contractors					
COM2023-348 01/24/2023 03/16/2023	Commercial Building Permit Certificate of Occupancy ISSUED Manfield Two Choice 3 LLC	2268 N LAKESHORE DR, 108, ROCKWALL, TX, 75087		\$76.50 1,000.00	\$76.50
Contact Type	Contact Name Business Phone	Contact Address			
Business Owner	Umair Kaimkhani 972-505-2565	10710 N Stemmons Fwy	Dallas	ТХ	75220
Property Owner	Collett Retail	2626 Cole Ave	Dallas	ТХ	75204
Contractors					
COM2023-405 01/26/2023 03/28/2023	Commercial Building Permit Certificate of Occupancy ISSUED 105 W Washington LLC	105 W WASHINGTON ST, 101, ROCKWALL, TX, 75087		\$75.00 1,254.00	\$75.00
	15				100

Page 2

1:51:45PM

CERTIFICATES OF OCCUPANCY ISSUED

For the Period 3/1/2023 to 3/31/2023

Permit Number	Permit Type	Site Address			
Application Date	Subtype	Parcel Number		Total Fees	
Issue Date	Status of Permit Business Name	Subdivision Name Plan Number	Valuation	Total SQF1	Fees Paid
Contact Turns	Contact Name	Contact Address	V allation	TOTAL SQL	rees I alu
Contact Type	Business Phone	Contact Address			
Business Owner	Lorne & Paul Liecty 214-288-2854	105 W Washington St	Rockwall	ТХ	75087
Property Owner	Lorne & Paul Liecty	105 W Washington St	Rockwall	ТХ	75087
Applicant	Tommy Brown (GC)				
Contractors					
:OM2023-728	Commercial Building Permit				
02/22/2023	Certificate of Occupancy	1018 RIDGE RD,		\$76.50	\$76.50
03/02/2023	ISSUED	ROCKWALL, TX 75087		1,153.00)
	Behavioral Transformations L	LC		1,100.00	,
Contact Type	Contact Name Business Phone	Contact Address			
Business Owner	Ben Klutts 972-965-8569	1018 Ridge Rd	Rockwall	ТХ	75087
Property Owner	RD Vanderslice	1408 S Lakeshore	Rockwall	тх	75087
					10001
Contractors			9-11		10007
Contractors OM2023-79	Commercial Building Permit		6 11		
	Commercial Building Permit Certificate of Occupancy	3064 N Goliad St.		\$76.50	\$76.50
OM2023-79		3064 N Goliad St, Rockwall, TX 75087	Brack	\$76.50	
OM2023-79 01/06/2023	Certificate of Occupancy				
OM2023-79 01/06/2023	Certificate of Occupancy ISSUED			\$76.50	
OM2023-79 01/06/2023 03/03/2023	Certificate of Occupancy ISSUED SALAD AND GO Contact Name	Rockwall, TX 75087	Dallas	\$76.50	
OM2023-79 01/06/2023 03/03/2023 Contact Type Business Owner	Certificate of Occupancy ISSUED SALAD AND GO Contact Name Business Phone Andy Husley	Rockwall, TX 75087 Contact Address		\$76.50 817.00	\$76.50
OM2023-79 01/06/2023 03/03/2023 Contact Type Business Owner	Certificate of Occupancy ISSUED SALAD AND GO Contact Name Business Phone Andy Husley 504-432-3611 (DARREL COLE,	Rockwall, TX 75087 Contact Address		\$76.50 817.00	\$76.50
OM2023-79 01/06/2023 03/03/2023 Contact Type Business Owner Inspection Report	Certificate of Occupancy ISSUED SALAD AND GO Contact Name Business Phone Andy Husley 504-432-3611 (DARREL COLE, SUPERINTENDENT CHAD IGNAGNI, PROJECT	Rockwall, TX 75087 Contact Address 14800 Landmark Blvd S. 207	Dallas	\$76.50 817.00 TX TX	\$76.50 75254
OM2023-79 01/06/2023 03/03/2023 Contact Type Business Owner Inspection Report Applicant	Certificate of Occupancy ISSUED SALAD AND GO Contact Name Business Phone Andy Husley 504-432-3611 (DARREL COLE, SUPERINTENDENT CHAD IGNAGNI, PROJECT MGR	Rockwall, TX 75087 Contact Address 14800 Landmark Blvd S. 207 14800 LANDMARK BLVD, STE 207	Dallas	\$76.50 817.00 TX TX	\$76.50 75254 75254
OM2023-79 01/06/2023 03/03/2023 Contact Type Business Owner Inspection Report Applicant Property Owner	Certificate of Occupancy ISSUED SALAD AND GO Contact Name Business Phone Andy Husley 504-432-3611 (DARREL COLE, SUPERINTENDENT CHAD IGNAGNI, PROJECT MGR	Rockwall, TX 75087 Contact Address 14800 Landmark Blvd S. 207 14800 LANDMARK BLVD, STE 207	Dallas	\$76.50 817.00 TX TX	\$76.50 75254 75254 77380
OM2023-79 01/06/2023 03/03/2023 Contact Type Business Owner Inspection Report Applicant Property Owner Contractors	Certificate of Occupancy ISSUED SALAD AND GO Contact Name Business Phone Andy Husley 504-432-3611 (DARREL COLE, SUPERINTENDENT CHAD IGNAGNI, PROJECT MGR METROPLEX AQUISITION	Rockwall, TX 75087 Contact Address 14800 Landmark Blvd S. 207 14800 LANDMARK BLVD, STE 207 1717 Woodstead, S .207	Dallas	\$76.50 817.00 TX TX	\$76.50 75254 75254
OM2023-79 01/06/2023 03/03/2023 Contact Type Business Owner Inspection Report Applicant Property Owner Contractors OM2023-798	Certificate of Occupancy ISSUED SALAD AND GO Contact Name Business Phone Andy Husley 504-432-3611 CDARREL COLE, SUPERINTENDENT CHAD IGNAGNI, PROJECT MGR METROPLEX AQUISITION	Rockwall, TX 75087 Contact Address 14800 Landmark Blvd S. 207 14800 LANDMARK BLVD, STE 207	Dallas	\$76.50 817.00 TX TX ands TX	\$76.50 75254 75254 77380 \$75.00

Page 3

1:51:45PM

CERTIFICATES OF OCCUPANCY ISSUED

For the Period 3/1/2023 to 3/31/2023

Permit Number Application Date Issue Date	Permit Type Subtype Status of Permit Business Name	Site Address Parcel Number Subdivision Name Plan Number	Valuation	Total Fees Total SQFT	Fees Paid
Contact Type	Contact Name Business Phone	Contact Address			
Business Owner	Missy Points 972-571-0007	939 E Interstate 30	Rockwall	ТХ	75032
Property Owner	Vista Properties	2227 Vantage St	Dallas	ТΧ	75207
Contact	Amber DeWitt	Business Owner's daughter	3		
Contractors					
COM2023-830	Commercial Building Permit				
02/28/2023	Temporary Certificate of Occ	upancy 5651 STATE HIGHWAY		\$306.00	\$306.00
03/09/2023	ISSUED	276	10 C	13,500.0	0
	Rockwall Friendship Baptist	Church		,	
Contact Type	Contact Name Business Phone	Contact Address			
Business Owner	Rockwall Friendship 972-772-7520	5651 STATE HIGHWAY 276	Royse City	ТХ	75189
Property Owner	Rockwall Friendship	5651 STATE HIGHWAY 276	Royse City	ТΧ	75189
Contractors					
COM2023-867	Commercial Building Permit				
03/02/2023	Temporary Certificate of Occ	upancy 2350 DISCOVERY BLVD		\$306.00	\$306.00
03/07/2023	ISSUED	Bldg 2 (E)	Ê.	34,739.0	0
	The Royalton at Discovery P	H2 Bldg 2 (E)			
Contact Type	Contact Name Business Phone	Contact Address			
Business Owner	SWBC RW2, LP 469-889-1661	5949 SHERRY LN, SUITE 750	Dallas	TX	75225
Property Owner	Spencer Byington	5949 Sherry Ln	Dallas	ТХ	75225
Contractors					
OM2023-879	Commercial Building Permit		:	***	
03/03/2023	Certificate of Occupancy	3140 HORIZON RD, 103,		\$76.50	\$76.50
03/17/2023	ISSUED	ROCKWALL, TX, 75032		2,607.00	
	Rockwall Dental Associates				

Page 4

1:51:45PM

CERTIFICATES OF OCCUPANCY ISSUED

For the Period 3/1/2023 to 3/31/2023

Permit Number Application Date Issue Date Contact Type	Permit Type Subtype Status of Permit Business Name Contact Name Business Phone	Site Address Parcel Number Subdivision Name Plan Number Contact Address	Valuation	Total Fees Total SQFT	Fees Paid
Business Owner	DFW Dental Associates PA 469-651-1776	15660 Dallas Parkway, Ste 925	Dallas	ТХ	75248
Property Owner	Lincoln Harris Properties	4510 Mecial Center Dr, Ste 110	Mckinney	ΤX	75069
Contractors					
COM2023-901 03/06/2023 03/28/2023	Commercial Building Permit Certificate of Occupancy ISSUED 105 W Washington LLC	105 W WASHINGTON ST, 103, ROCKWALL, TX, 75087	1 1 0.000	\$75.00 1,293.00	\$75.00
Contact Type	Contact Name Business Phone	Contact Address			
Business Owner	Lorne & Paul Liecty 214-288-2854	105 W Washington St	Rockwall	ТХ	75087
Property Owner	Lorne & Paul Liecty	105 W Washington St	Rockwall	ТХ	75087
Applicant	Tommy Brown (GC)				
Contractors					
COM2023-977 03/09/2023	Commercial Building Permit Certificate of Occupancy	890 ROCKWALL PKWY,		\$75.00	\$75.00
03/29/2023	ISSUED North Pediatrics	100, ROCKWALL, TX, 75032		4,318.00	
Contact Type	Contact Name Business Phone	Contact Address			
Business Owner	Mohrokh Hedayati 940-391-5076	890 Rockwall Pkwy	Rockwall	ТХ	75032
Property Owner	ARHC RMRWLTX01, LLC	PO Box 714405	Cincinnati	ОН	45271
Contractors			0 0. est		

Total Valuation: Total Fees: \$1,369.50 Total Fees Paid: \$1,369.50



March 2023 Monthly Report

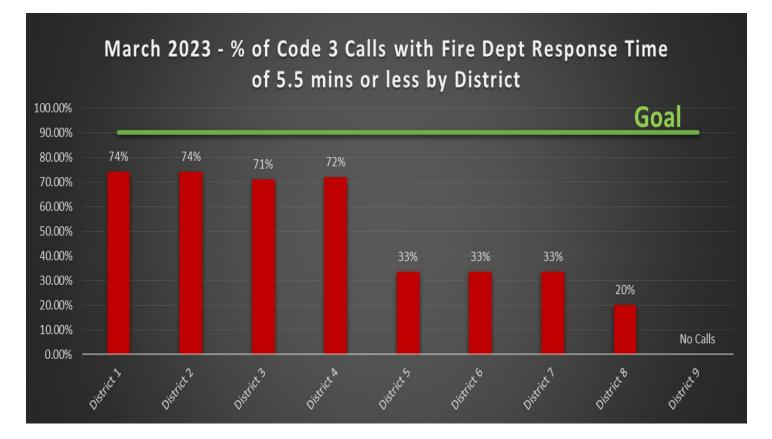
Top 10 NFIRS Call Types

733 Smoke detector activation due to malfunction
745 Alarm system activation, no fire - unintentional
550 Smoke Detector Battery Change/Install
622 No incident found on arrival at dispatch address
412 Gas leak (natural gas or LPG)
735 Alarm system sounded due to malfunction
322 Motor vehicle accident with injuries
324 Motor vehicle accident with no injuries.
611 Dispatched & canceled en route
311 Medical assist, assist EMS crew

FU	RSO	Call	l I y	pe	s						
0	20	40	60	80	100	120	140	160	180	200	

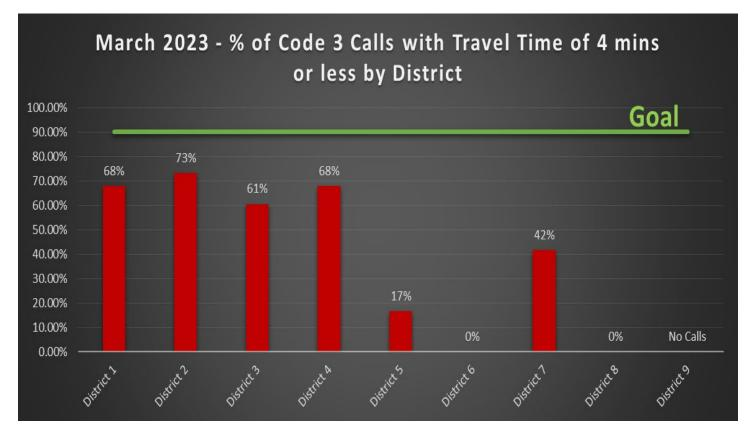
All Calls By NFIRS Call Type	Incident Count
111 Building fire 113 Cooking fire, confined to container	4
131 Passenger vehicle fire (cars, pickups, SUV's)	3
132 Road freight or transport vehicle fire (Commercial Vehicles)	
137 Camper or recreational vehicle (RV) fire	1
154 Dumpster or other outside trash receptacle fire	1
300 Rescue, EMS incident, other	2
311 Medical assist, assist EMS crew	189
322 Motor vehicle accident with injuries	14
323 Motor vehicle/pedestrian accident (MV Ped)	1
324 Motor vehicle accident with no injuries.	24
331 Lock-in (if lock out , use 511)	27
400 Hazardous condition, other	1
412 Gas leak (natural gas or LPG)	10
413 Oil or other combustible liquid spill	3
440 Electrical wiring/equipment problem, other	2
444 Power line down	6
445 Arcing, shorted electrical equipment	1
451 Biological hazard, confirmed or suspected	1
500 Service Call, other	1
520 Water problem, other	1
531 Smoke or odor removal	1
550 Smoke Detector Battery Change/Install	9
553 Public service	3
554 Assist invalid	1
555 Defective elevator, no occupants	3
600 Good intent call, other	1
611 Dispatched & canceled en route	27
622 No incident found on arrival at dispatch address	9
651 Smoke scare, odor of smoke	3
652 Steam, vapor, fog or dust thought to be smoke	1
671 HazMat release investigation w/no HazMat	1
715 Local alarm system, malicious false alarm	1
730 System malfunction, other	4
732 Extinguishing system malfunction (activation)	1
733 Smoke detector activation due to malfunction	7
734 Heat detector activation due to malfunction	1
735 Alarm system sounded due to malfunction	11
736 CO detector activation due to malfunction	1
740 Unintentional transmission of alarm, other	1
741 Sprinkler activation, no fire - unintentional	1
743 Smoke detector activation, no fire - unintentional	3
745 Alarm system activation, no fire - unintentional	8
813 Wind storm, tornado/hurricane assessment	3
Grand Total	370

District	Total Number of Calls	Percent of Runs per District	Number of Calls in 5.5 mins or Less	Average FD Response Time Minutes	% in 5.5 min or less	Goal of 90%
District 1	81	27%	60	0:05:07	74%	90%
District 2	97	33%	72	0:04:49	74%	90%
District 3	38	13%	27	0:04:42	71%	90%
District 4	50	17%	36	0:05:03	72%	90%
District 5	12	4%	4	0:05:49	33%	90%
District 6	3	1%	1	0:06:18	33%	90%
District 7	12	4%	4	0:06:15	33%	90%
District 8	5	2%	1	0:07:29	20%	90%
District 9	0	0%	0	0:00:00	No Calls	90%
Department	298	100%	205	0:05:05	69%	90%



March 2023 Travel Time by District

District	Total Number of Calls	Percent of Runs per District	Number of Calls in 4 or Less	Average Travel Time Minutes	% in 4 min or less	Goal of 90%
District 1	81	27%	55	0:04:06	68%	90%
District 2	97	33%	71	0:03:46	73%	90%
District 3	38	13%	23	0:03:46	61%	90%
District 4	50	17%	34	0:04:02	68%	90%
District 5	12	4%	2	0:04:58	17%	90%
District 6	3	1%	0	0:05:38	0%	90%
District 7	12	4%	5	0:05:22	42%	90%
District 8	5	2%	0	0:06:31	0%	90%
District 9	0	0%	0	0:00:00	No Calls	90%
Department	298	100%	190	0:04:05	64%	90%





Total Dollar Losses

March 2023



 Print Date/Time:
 04/06/2023 16:11

 Login ID:
 rck\dgang

 Layer:
 All

 Areas:
 All

Rockwall Fire Department

ORI Number: TX504 Incident Type: All Station: All

	Current Month	Last Month	Same Month Last Year	Year To Date	Last Year To Date
Total Property Loss:	\$0.00	\$468,430.00	\$190,000.00	\$994,430.00	\$787,100.00
Total Content Loss:	\$0.00	\$1,204,000.00	\$5,000.00	\$1,714,100.00	\$840,000.00
Total Property Pre-Incident Value:	\$0.00	\$6,146,850.00	\$58,317,920.00	\$57,340,990.00	\$60,261,790.00
Total Contents Pre-Incident Value	\$0.00	\$12,213,828.00	\$21,005,000.00	\$24,213,828.00	\$21,735,000.00
Total Losses:	\$.00	\$1,672,430.00	\$195,000.00	\$2,708,530.00	\$.00
Total Value:	\$.00	\$18,360,678.00	\$79,322,920.00	\$81,554,818.00	\$81,996,790.00

Fire Prevention, Education, & Investigations Division Monthly Report March 2023











Rockwall Police Department Monthly Activity Report

March-2023

ACTIVITY	CURRENT MONTH	PREVIOUS MONTH	YTD	YTD	YTD %		
ACTIVITI	MARCH	FEBRUARY	2023	2022	CHANGE		
	Minici			2022	CHARGE		
PART 1 OFFENSES Homicide / Manslaughter 0 0 0 0.00%							
Sexual Assault	2	1	3	5	-40.00%		
Robbery	1	0	2	5	-60.00%		
	2	2	8	8	0.00%		
Aggravated Assault		3					
Burglary	7		11	8	37.50%		
Larceny	53	55	159	163	-2.45%		
Motor Vehicle Theft	10	9	26	11	136.36%		
TOTAL PART I	75	70	209	200	4.50%		
TOTAL PART II	118	109	342	359	-4.74%		
TOTAL OFFENSES	193	179	551	559	-1.43%		
r	A	ADDITIONAL S	TATISTICS				
FAMILY VIOLENCE	11	4	30	23	30.43%		
D.W.I.	10	12	30	38	-21.05%		
		ARRES	TS				
FELONY	23	15	64	65	-1.54%		
MISDEMEANOR	55	47	148	165	-10.30%		
WARRANT ARREST	8	5	19	20	-5.00%		
JUVENILE	4	5	14	22	-36.36%		
TOTAL ARRESTS	90	72	245	272	-9.93%		
		DISPAT	СН				
CALLS FOR SERVICE	2472	2126	6822	5613	21.54%		
		ACCIDE	NTS				
INJURY	2	1	5	17	-70.59%		
NON-INJURY	91	81	243	194	25.26%		
FATALITY	0	0	0	0	0.00%		
TOTAL	93	82	248	211	17.54%		
<u></u>		FALSE AL	ARMS	I I			
RESIDENT ALARMS	47	27	116	134	-13.43%		
BUSINESS ALARMS	181	151	463	435	6.44%		
TOTAL FALSE ALARMS	228	178	579	569	1.76%		
Estimated Lost Hours	150.48	117.48	382.14	375.54	1.76%		
Estimated Cost	\$3,579.60	\$2,794.60	\$9,090.30	\$8,933.30	1.76%		
	,	ROCKWALL NARC	,				
		Number of Cases		1			
		Arrests		3			
		Arrest Warrants Search Warrants	0 5				
			Seized				
		Marijuana	7.4 oz				
		Cocaine Methamphetamine	8000 g 22.7 g				
		Xanax	4 pills				
		Hydrocodone	1 pill				
		Fentanyl THC Oil	1140	0 pills 7 g			
			02	' y			

Rockwall Police Department Dispatch and Response Times

March 2023

	Police Department				
	Average Response Time				
Priority 1		Number of Calls	187		
Call to Dispatch	0:00:38				
Call to Arrival	0:05:21				
% over 7 minutes	25%				
	Average Response Time				
Priority 2		Number of Calls	1087		
Call to Dispatch	0:02:53				
Call to Arrival	0:11:35				
% over 7 minutes	14%				
	Average Response Time				
Priority 3		Number of Calls	62		
Call to Dispatch	0:02:52				
Call to Arrival	0:09:47				
% over 7 minutes	48%				

Average dispatch response time goals are as follows:

Priority 1: 1 Minute

Priority 2: 1 Minute, 30 Seconds

Priority 3: 3 Minutes





Monthly Report March 2023





LITTLE KICKERS 38 PARTICIPANTS





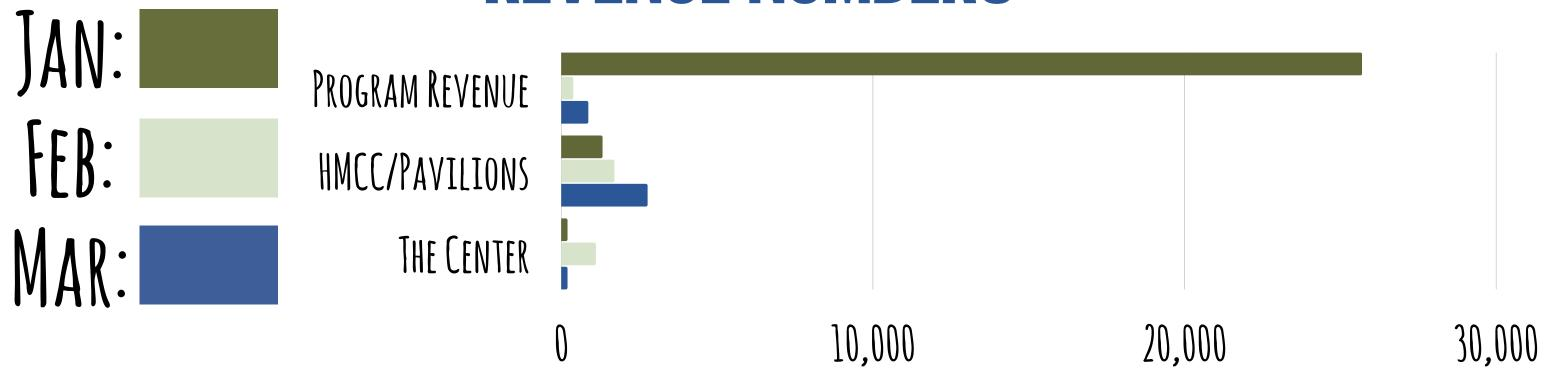
SNAP EASTER 92 PARTICIPANTS








REVENUE NUMBERS




Upcoming:

Fishing Derby	May 6 - Harry Myers Park
Founders Day Festival	May 20 - Harry Myers Park
May the Fourth Star Wars Concert	May 4 - The Harbor


PARKS PROJECT UPDATE – MARCH 2023



AMPHITHEATER EPOXY PROJECT



NEW PARKS BUILDING





HARRY MYERS TRELLIS STAINING



DISCOVERY STATUE COMPLETION

Other Projects

HARRY MYERS DISC GOLF COURSE WORK

HARRY MYERS SPLASHPAD PAINTING

Sales Tax Collections - Rolling 36 Months

	General Fund	TIF	
	Sales Tax	Sales Tax	
Mar-20	1,458,193	19,955	
Apr-20	1,292,639	15,829	
May-20	1,605,986	17,538	
Jun-20	1,345,598	5,881	
Jul-20	1,376,026	13,529	
Aug-20	1,979,539	17,706	
Sep-20	1,573,352	12,179	
Oct-20	1,558,570	14,888	
Nov-20	1,989,955	15,299	
Dec-20	1,634,280	14,994	General Fund Sales Tax
Jan-21	1,718,364	13,341	3,000,000
Feb-21	2,244,778	14,935	
Mar-21	1,521,031	12,738	2,500,000
Apr-21	1,952,165	10,954	2,000,000
May-21	2,651,412	18,252	
Jun-21	2,080,645	27,773	1,500,000
Jul-21	1,877,982	22,940	1,000,000
Aug-21	1,930,521	24,860	500,000
Sep-21	1,882,276	27,803	500,000
Oct-21	1,860,016	19,744	
Nov-21	2,317,862	21,385	JAN FEB MAR APR MAY JUN JUL AUG SEP OCT NOV DEC
Dec-21	1,963,345	23,464	■ 2020 ■ 2021 ■ 2022 ■ 2023
Jan-22	2,040,002	20,495	
Feb-22	2,664,185	23,976	
Mar-22	1,786,902	21,605	TIF Sales Tax
Apr-22	1,633,850	17,548	45,000
May-22	2,559,349	26,254	
Jun-22	2,050,066	25,127	35,000
Jul-22	2,135,457	29,738	
Aug-22	2,381,510	34,190	25,000
Sep-22	2,092,217	36,105	
Oct-22	2,177,040	25,420	15,000
Nov-22	2,291,130	17,990	
Dec-22	2,068,593	21,213	5,000
Jan-23	2,231,654	21,134	JAN FEB MAR APR MAY JUN JUL AUG SEP OCT NOV DEC
Feb-23	2,817,677	24,982	2 020 2 022 2 021 2 023
Mar-23	1,970,432	20,438	

Notes:

75% of total sales tax collected is deposited to the General Fund each month

Comptroller tracks sales tax generated in the TIF and reports it monthly

75% of TIF sales tax (city share) is pledged to the TIF

Monthly Water Consumption - Rolling 27 Months

	Total Gallons	Daily Average	<u>Maximum Day</u>
Jan-21	157,800,928	6,718,182	7,179,987
Feb-21	199,821,312	8,288,901	17,044,360
Mar-21	230,130,315	7,423,560	9,739,996
Apr-21	289,545,756	9,651,525	12,683,656
May-21	247,421,005	7,981,324	10,400,411
Jun-21	342,904,230	11,430,141	16,988,604
Jul-21	446,687,809	14,409,284	17,918,524
Aug-21	486,443,590	15,691,730	18,928,160
Sep-21	377,898,464	17,173,544	19,016,086
Oct-21	293,280,384	11,880,576	15,338,545
Nov-21	280,398,508	9,346,618	12,584,820
Dec-21	262,730,021	8,475,163	10,313,293
Jan-22	245,557,172	7,921,199	10,742,941
Feb-22	211,955,941	7,569,855	10,394,759
Mar-22	256,035,618	8,529,214	10,544,988
Apr-22	281,707,217	9,390,241	11,718,730
May-22	356,050,664	11,485,506	15,634,756
Jun-22	496,374,560	16,545,820	21,414,344
Jul-22	679,705,160	21,925,974	24,474,168
Aug-22	534,145,350	17,230,494	23,206,750
Sep-22	434,247,536	14,474,915	17,617,728
Oct-22	421,229,833	13,588,058	17,692,206
Nov-22	228,795,657	7,626,522	11,187,251
Dec-22	249,341,535	8,043,275	12,260,392
Jan-23	243,528,725	7,855,765	11,040,666
Feb-23	198,103,255	7,075,116	8,544,708
Mar-23	220,326,930	7,107,320	10,825,669

Source: SCADA Monthly Reports generated at the Water Pump Stations

